

1



# Mid-West Five Year Forest Plan 2021-2025

## Foreword

I have great pleasure in publishing Coillte's Mid-West Five Year Forest Plan for our forests. The purpose is to set out plans for the forest and non-forest business that will take place in the BAU (Business Area Unit) during the plan period. In practicing sustainable forest management Coillte's aim is to develop its forests in a way that is environmentally, socially and economically sustainable. A key part of our business is sharing our plans with our neighbours, communities and stakeholders and endeavouring to incorporate their views where possible. The topics covered in the five year forest plan include:

The topics covered in the five year forest plan

# **Commercial Forest Planning:**

- Tree Planting
- Timber Harvesting
- Timber Sales
- Forest Roads and Access
- Licenses and Lettings, Recreation
- Land Acquisition and Property Sales
- Non Forest Business such as Renewable Energy

# Forest Planning for public benefits and public use:

- Community facilities and benefits
- Recreational and tourism infrastructure and partnerships
- Access to our forests
- Environmental enhancement measures such as biodiversity and nature conservation

## Forest Planning for sustainable use of resources:

- Sustainable Forest Management
- Long Term Retention of Trees
- low impact silvicultural <sup>1</sup>systems
- water quality
- forest design
- use of chemicals



Mark O'Loughlin, Mid-West BAU Manager

<sup>&</sup>lt;sup>1</sup> Growing, cultivating and felling trees

## Statement of Compliance with Principles of Sustainable Forestry Management

The Coillte estate is a rich, high quality environmental resource, with the potential to interact with people, landscape, water and biodiversity. As such, Coillte recognises and seeks to minimise any potential adverse impacts of our business on the environment through responsible environmental management.

As part of our commitment to the stewardship of our forests, we seek and welcome comments and suggestions from stakeholders with regard to environmental issues. Through this partnership approach we also encourage co-operation from our stakeholders.

As a prerequisite to all our operations, Coillte is committed to the protection of the environment from all of our operations and activities associated with our forestry, property sales and energy businesses.

#### Our objectives are to:

- 1. Implement an organisation-wide system for managing environmental issues. The Director of Stewardship, Risk and Advocacy has responsibility for managing the implementation of our environmental management system (EMS).
- Manage our business in full compliance with all applicable laws, directives and regulations, as well as voluntary external accredited schemes to which we subscribe e.g. the Forest Stewardship Council<sup>®2</sup> (FSC<sup>®</sup>) and the Programme for the Endorsement of Forest Certification (PEFC<sup>™</sup>).
- 3. Prevent negative environmental impacts through a system of operational controls that include communication, written instructions and appropriate training
- 4. Continually improving environmental performance by setting and reviewing objectives & targets related to significant environmental risks and putting into effect programmes to reduce those risks.
- 5. Communicate, as appropriate, to Coillte staff and stakeholders, contractors and their employees and the communities within which we operate.

Mark O'Loughlin

Make O'Longli.

Mid West BAU Manager

<sup>&</sup>lt;sup>2</sup> FSC licence code FSC- C005714

# **Table of Contents**

1.	Coillte and our Five Year Forest Plans
2.	Mid West BAU155
3.	The Mid West Five Year Forest Plan
4.	Sustainable Forest Management Policies and Proposals
Appendi	x I - Summary of Archaeological Sites in Mid West BAU36
Appendi	x II - Habitats and Species in Mid West BAU39
Appendi	x III – Recreation Facilities in the BAU45
Appendi	x IV – Monitoring46
Appendi	x VI – Forest Details
Appendi	x VI – BAU Map50

# 1. Coillte and Five Year Forest Plans

# 1.1 Coillte

Coillte is Ireland's leading forestry company and largest supplier of timber in Ireland with operations in timber panel production, renewable energy and land management. Our core purpose is to manage our forests sustainably and enable a vibrant forestry sector in Ireland. As the largest landowner in Ireland we enable the development of renewable energy projects on our lands in order to address climate change.

# History

Coillte was established under the Forestry Act of 1988 as a private limited company registered under and subject to the Companies Acts 1963-86. All of the shares in the company are held by the Minister for Agriculture, Food and the Marine and the Minister for Public Expenditure and Reform on behalf of the Irish State. The Board of Directors is appointed by the Minister for Agriculture. Coillte commenced trading in 1989 when it acquired ownership and management of the Irish State's forests.

# **Coillte Today**

The company is a forestry and forest products business, with interests in renewable energy. The company has three operating divisions - Coillte Forest, who manage all aspects of the forestry business, a Land Solutions business and Medite Smartply, a leading manufacturer of sustainable timber construction panels.

The company employs approximately 800 people across Ireland and the UK. Our business supports and enables a vibrant forestry sector in Ireland which is estimated to provide over 12,000 jobs, mostly in rural Ireland.

The Forest Service (Department of Agriculture, Food and the Marine) is the forest authority in Ireland and regulates the forest industry. The Forest Service is responsible for ensuring the development of forestry within Ireland in a manner and to a scale that maximises its contribution to national socio-economic well-being on a sustainable basis that is compatible with the protection of the environment.

# Nature Conservation and Biodiversity

The Coillte estate consists of a varied tapestry of different habitats, ranging from conifer forests and mixed or broadleaved forests, to open bogs and heathlands, to lakes and rivers. Independent ecologists have identified the areas on our estate with the best value for biodiversity. These are then mapped and managed by Coillte as biodiversity areas. Currently, 90,000 hectares of our lands (about 20% of the estate), in more than 2,300 sites, are mapped as biodiversity areas where nature conservation and biodiversity enhancement are the primary management objective. We work with and respect nature across all of our forest lands, identifying, mapping and protecting important features of biodiversity. A list of important wildlife and their habitats and species in this BAU can be found in Appendix II of this five year forest plan (insert link to Appendix II)

## **Outdoor Recreation**

Coillte operate an open forest policy and welcome all visitors to our lands according to the 'Leave no Trace' principals. As Ireland's leading provider of outdoor recreation we have more than 260 forest recreation sites for you to enjoy. For more information on how to get out and enjoy the outdoors and for details of all our recreation sites see <a href="http://www.coillte.ie/our-forests/explore/">http://www.coillte.ie/our-forests/explore/</a>

# **1.2** Renewable Energy

Coillte is committed to the development of renewable energy in Ireland, as we move towards a sustainable future with enhanced energy security. As the largest provider of high quality sites to the renewable energy sector, Coillte is making a significant contribution to Ireland's 2030 target of achieving 70% of its electricity consumption from renewable sources. Coillte is fully aligned with

government and EU policy in terms of the role we play in relation to renewable energy development in Ireland.

Ireland's dependence on imported fossil fuel has left energy consumers vulnerable in terms of energy security, energy price volatility and exposure to carbon taxes. Reducing Irelands reliance on fossil fuel imports, reducing our greenhouse gas emissions and improving domestic fuel security are key pillars for developing a green economy.

Coillte has already made a significant contribution towards the development of renewable energy in Ireland over the last 20 years. Over the course of the five year forest plan period and beyond, Coillte has a very important role to play, both as a developer and a land owner, in helping Ireland reach its 2030 renewable energy targets and in helping reduce Ireland's carbon emissions. Coillte proposes to do this through facilitating the development of multiple renewable energy technologies. In terms of developing our renewable energy resources we are committed to:

- Open and transparent public participation and consultation in renewable energy projects with stakeholders and local communities.
- Best in class Environmental Impact Assessment and Appropriate Assessment that enhances and preserves local ecology and the habitats therein.
- Complying with all relevant environmental legislation, health and safety legislation, regulations and other requirements as they arise.
- Minimising the impact of wind farm development on the surrounding landscape and surrounding forestry in so far as that is possible through careful siting and design.
- Considering the impact on recreational users, and also the opportunity there may be when developing a wind farm to develop enhanced recreational facilities.
- Mitigating against the risk of pollution and conducting our business in an environmentally friendly way.

# **1.2.1** Public Participation and Consultation for renewable energy projects

Coillte supports proper planning and sustainable development and fully understands that the development of renewable energy projects must afford appropriate protection to the social, environmental and economic pillars of sustainability. We are committed to ensuring that people are aware of our plans and policies and that we present all of our information in a clear and understandable manner.

Coillte's policy is to consult widely with national and local stakeholders in all stages of the wind farm development from pre-planning, development and operational phases. In addition, all projects developed by Coillte provide a Community Benefit mechanism as part of the project.

While not currently a statutory requirement of the Irish planning system, Coillte insists that, in all instances where wind turbines are proposed on the Coillte estate, the relevant host community is consulted about that proposal prior to any Planning Application being lodged with the relevant Planning Authority. As part of Coillte's commitment to the responsible stewardship of its forests, it seeks and welcomes comments and suggestions from stakeholders about how it manages its forests in the most responsible way for the benefit of society and future generations.

# 1.2.2 Wind Energy

Coillte's lands possess some of the best onshore wind regimes in Ireland due, inter alia, to its altitude, aspect and location. It also often particularly suitable for wind farm development due to its remoteness, accessibility, distance from dwellings and visibility relative to areas with high scenic amenity.

Coillte is aware that wind energy is a proven technology and according to the Irish Wind Energy Association (IWEA), it provided 24% of our Irish electricity demand in 2015. As outlined in the White Paper 'Ireland's Transition to a Low Carbon Energy Future 2015-2030', Coillte too recognises that "onshore wind will continue to make a significant contribution"3 to meeting Ireland's energy needs.

Should you require further information regarding Coillte's involvement in the wind energy industry, please do not hesitate to contact us at **info@coillte.ie** 

# 1.2.3 Biomass

The key guiding principle for Coillte's vision is that Ireland's biomass is a limited and valuable indigenous resource and should be harnessed in a way that maximises value throughout the supply chain. Coillte does so by providing competitive, long term and secure biomass fuel supply contracts for its woodchip clients and also assists in the evaluation of both the technical and commercial viability of projects for large scale industrial energy users. Coillte continues to play a key leadership role in delivering sustainable biomass energy solutions to the Irish biomass industry through its regional processing hub supply model. We operate a number of regional biomass fuel supply hubs throughout the country. Coillte provide full chain of custody from forest to boiler ("stump to steam") and all wood chip is produced strictly in accordance with quality specifications set out in I.S. CEN/TS 14961: 2005, with a significant emphasis on optimisation of wood flow to minimise haulage distances for all transportation required. Coillte processing hub now support a range of supply chain jobs and underpins significant annual energy and carbon savings for its clients. Should you require any further details regarding Coillte's involvement in the biomass industry, please do not hesitate to contact us at **biomass@coillte.ie**.

# **1.2.4 Other Renewable Technologies**

In addition to playing a leadership role in wind energy and biomass production, Coillte is currently engaged in a process to assess the potential opportunities for solar energy on the Coillte estate. Coillte is also assessing recent technology developments in the area of energy storage. Furthermore, the potential for hydro energy may also be considered on the estate along with any other emerging technologies. Work is underway to understand these technologies and their potential application for Coillte, either being integrated into our existing energy projects or developed as standalone projects in the future.

# **1.3 Coillte's Resource Management Approach**

During 2011 and 2012 a major project was undertaken within Coillte Forest to review fundamentally our approach to managing our forest resource. The underlying objective of this work is to use optimisation techniques to ensure we are maximising the return from the land resource in a balanced and sustainable manner. In 2013 this project moved into implementation phase and, after a successful pilot programme, has now been adopted as the primary planning tool for Coillte forest. The schedule itself is built through running a management model. It is important that the model reflects

- the costs and benefits of all possible actions,
- the crop and site types and the circumstances under which each action is allowed,
- and the relevant management objectives and constraints operating at a strategic and local level

As the model was developed and refined each BAU was consulted on the model as it applies to their area. The outputs of the management model may span multiple years or decades and in this format, will be used as a strategic resource management tool.

A major benefit of the approach to Coillte is the speed with which a new national activity schedule is generated which reflects, for example, the impact of storm or a significant shift in markets. In extreme cases a stand may have its scheduled fell year shifted as frequently as every quarter, as

<sup>&</sup>lt;sup>3</sup>http://www.dcenr.gov.ie/energy/SiteCollectionDocuments/Energy-Initiatives/Energy%20White%20Paper%20-%20Dec%202015.pdf

the model is re-run to incorporate emerging information on demand or crop parameters. This is why forest management principles, objectives and constraints are reflected into the model and form the basis the BAU plan.

Once these principles are agreed, each model run during the lifetime of the BAU Strategic Plan will comply with the principles, as will the ensuing harvest schedule. The harvest activity levels are available to view on our Webmap, these draft activity levels are based on an initial run. Where changes occur due to public feedback or from other influences e.g. environmental or policy, which cause an increase of over 20% in activity within a property these areas will be published on Coillte's website as having changed significantly since initial publication.

#### **1.4** Benefits of Coillte to the public

As the largest provider of timber and timber products in Ireland Coillte enables a vibrant forest sector employing around 12,000 people, mostly in rural Ireland. In addition to these benefits to the economy in terms of sustainable forest products and energy production, Coillte's forests provide a range of social, environmental, recreational, health and tourism benefits to the State and its people.

Coillte operate an open forest policy and welcome over 18 million visitors to our lands each year. We provide over 260 forest recreation sites, twelve forest parks, six dedicated mountain bike trails and more than 3,000 km of walking trails on our lands. We are members of Leave No Trace Ireland and work closely with them to promote responsible use of the outdoors. Coillte also manage over 20% of our forest estate exclusively for nature conservation and biodiversity protection. Our forests are multi-use and commercial timber management and recreation are not exclusive of each other and can and do exist side by side on the Coillte Estate. Habitat restoration projects such as Coillte's EU funded LIFE Projects, and recreation partnerships like the Dublin Mountains Partnership are showcase projects that demonstrate best practice in natural resource management.

#### 1.4.1 Trees, Carbon and Climate Change

In addition to being important resources for construction and for energy production our forests are also important natural systems for capturing and storing carbon from the atmosphere. Carbon dioxide is perhaps the main gas responsible for climate change and trees are key to the battle against it.

As they grow, trees remove carbon dioxide gas from the air. They convert this carbon into wood while at the same time releasing pure oxygen back into the atmosphere. This is incredibly valuable, ensuring forests, with thousands of trees are both an effective carbon store and carbon sink.

The quicker a forest grows, the more carbon it removes from the atmosphere. Conifers grow at a faster rate than other trees, which is why they are perfect for carbon sequestration. Our fastest growing conifers have an average growth rate of 18 cubic metres per year compared to an average of 4 cubic metres for slower growing broadleaf tree.

If managed appropriately, commercial forests can have an advantage over natural forests in terms of removing and storing carbon. Maturing trees in a natural forest can lose as much carbon to the atmosphere through decay as they absorb through growth. A managed forest however will continue to absorb carbon over multiple generations, as trees are harvested at maturity and replaced with new young trees. This maintains a rapid rate of carbon sequestration.

The timber products made from forest wood also lock carbon away, which means that using timber products for construction in place of more conventional materials such as bricks, concrete and steel also leads to further net reduction of carbon emissions.

In summary, well managed plantation forests have a triple benefit in combating climate change:

- 1) Tree absorb carbon from the atmosphere.
- 2) This carbon is then stored in timber products after harvesting.
- 3) Timber products can substitute carbon heavy products like concrete and steel.

And finally, trees are always replanted after harvesting to restart the cycle of absorption again.

Coillte consult with local communities in a number of ways, for example through planning consultation process, through direct liaison via annual BAU consultation meetings, through our online portal and directly through operational consultation. Coillte endeavour at all times to accommodate the requirements of stakeholders where possible.

# 1.4.2 Coillte Nature

Coillte Nature is the not-for-profit branch of Coillte that is dedicated to the restoration, regeneration and rehabilitation of nature across Ireland. Our mission is to deliver real impact on the climate and biodiversity crises through innovative projects-of-scale across four strategic themes:

- Reforesting our landscapes by planting new native woodlands on un-forested land
- Restoring important biodiversity areas by investing in major habitat improvements
- Regenerating urban forests for the benefit of people and nature
- Rehabilitating ecosystem services by bringing sensitive or degraded lands into better health

For more information, see <a>www.coillte.ie/coillte-nature/</a>

#### 1.5 Meeting external challenges and constraints

Coillte and all of its forests, lands and operations are subject to a number of key external factors. Typically these arise as policies or legislation relating to forestry which drive change and can have a major influence on our future. Understanding and anticipating these factors is vital in order to manage change proactively rather than responding to it reactively and Coillte work proactively with our key statutory and non-statutory regulators. The following table outlines some of the principal challenges and commitments. The Five Year Forest Plans will each contribute to meeting these challenges and constraints.

## 1.5.1 Statutory and non-Statutory regulation and certification of forestry

	Response
<b>National Forestry Programme 2014-2020</b> "To develop an internationally competitive and sustainable forest sector that provides a full range of economic, environmental and social benefits to society and which accords with the Forest Europe definition of sustainable forest management."	In response to the National Forestry Programme: Coillte will set and meet targets for the national timber supply. Coillte will seek to increase the recreational value of some of its forests. Coillte will continue to manage 20% of all its forests exclusively for nature conservation and biodiversity
National Biodiversity Plan Ireland is a signatory to the 1992 Convention on Biological Diversity and is committed to biodiversity protection and enhancement measures in the National Biodiversity Plan.	Coillte is making a meaningful contribution to the National Biodiversity Action Plan through the designation of 20% of its forest estate overall for nature conservation and biodiversity management. Coillte initiated a partnership with the National Biodiversity Data Centre based in Waterford which currently holds more than 85,000 records of different species of animals and plants from Coillte lands.

EC Habitats Directive and EC Birds Directive (92/43/EEC) as transposed into Irish law under the S.I. No. 477 of 2011 EUROPEAN COMMUNITIES (BIRDS AND NATURAL HABITATS) REGULATIONS 2011. The EU Directive on the conservation of natural habitats and of wild fauna and flora provides for the protection of habitats and their species, and where necessary their restoration to favourable conservation status.	Coillte is committed to achieving or maintaining favourable condition of all of the Special Areas of Conservation (SACs), Special Protection Areas (SPAs) and Natural Heritage Areas (NHA) on its lands. All forest operations which potentially could impact on such sites are assessed under the criteria outlined as required by the Regulations.
Water Framework Directive (2000/60/EC) The EU Water Framework Directive establishes a framework for the protection of rivers, lakes, coastal and ground waters by requiring States to achieve good ecological status for all waters, ensuring that status does not deteriorate in any waters. The summary timetable and work programme for the production of the second cycle of River Basin Management Plans (RBMPs) 2015-2021 was published in July 2015. In addition a Significant Water Management Issues (SWMI) report will be published and will be open to public consultation until December 2015. This will feed into the draft River Basin Management Plans for 2015-2021 to be published in December 2016. The RBMPs will be open to further public consultation with a view to publish an updated and final version in December 2017.	National Surface and Drinking Water Regulations have been enacted since 2007 to give legal status to the criteria and standards to be used for classifying surface waters in accordance with the ecological objectives approach of the Water Framework Directive. The classification of waters is a key step in the river basin management planning process and is central to the setting of objectives and the development of programmes of measures. Waters classified as 'high' or 'good' must not be allowed deteriorate. Waters classified as less than good must be restored to at least good status within a prescribed timeframe. The environmental targets or goals and the programmes of measures (POMs) to be included in river basin management plans must therefore reflect these requirements. Coillte has been proactive with the regulatory agencies, such as the Forest Service, Inland Fisheries Ireland, Local Authorities, EPA and NPWS, in deriving POMs to be implemented by the forest sector in avoiding and/or minimising the potential impact of forest activities on water quality. A central tenet of the POMs is the adherence to the Forest Service Code of Best Forest Practice and Guidelines, including all relevant regulations and requirements, and the Forest Standards for Ireland (National, FSC and PEFC). Furthermore, compliance will be assessed by way of independent audits by the Forest Service, the FSC and PEFC.
Sustainable Forest Management (SFM) SFM is the forestry sector's response to sustainable development. Balancing the economic, environmental and social elements is now the accepted way by which forest management is conducted. Forest certification ensures best forest practice is implemented and provides stakeholders with an opportunity to contribute to the management of forests. Compliance with forest certification standards is assessed annually by independent auditors.	Coillte is fully committed to a policy of sustainable management of all of its forests and forest lands. Coillte applied for FSC certification of its forests in 2000 and were awarded an FSC certificate in 2001. Coillte applied for PEFC certification of its forests in 2013 and were awarded a PEFC certificate in 2014. These external forest management certification schemes endorse Coillte's policy of sustainable forest management, balancing the social, economic and environmental aspects of forest management.

## 1.5.2 Pests and Diseases

Coillte also respond to external factors that have a significant impact on its forests. One example is the disease Phytophthora Ramorum also known as sudden oak death which has been detected in a number of BAUs. Another is Chalara fraxina which is a serious fungal disease of ash trees. This has caused widespread damage to ash populations in continental Europe and was recently detected in a number of privately owned forests.

Coillte liaise closely with Forest Service with regard to this significant potential threat to our Ash woodlands and will respond immediately to any mitigation measures proposed.

In addition, Coillte carry out forest health surveys of its estate and assist in the monitoring of nationally important forest pests such as Ips typographus, the eight-toothed bark beetle, where appropriate.

## **1.5.3 Societal Expectations**

A number of changes in modern society also impact Coillte's management and planning for its forest estate and these include:

- A greater awareness of environmental issues amongst the public leading to a demand for higher standards of environmental protection.
- Coillte has responded to an increased appreciation of landscape and of the place of forests in the landscape by new policies and practices in relation to forest design and by new approaches to felling decisions, in particular looking at alternatives to extensive clear felling where possible.
- A higher demand for access, recreational and tourism facilities in forests and in the types of recreation demanded – Coillte practices an open forest policy where all of its forests are open for walking, and has increased its provision of special trails including improved provision of waymarked ways and looped walks, mountain bike trails and nature trails. Coillte frequently enters into partnerships with local communities, local development and tourism groups, county councils, and with development bodies such as Fáilte Ireland, Waterways Ireland and the Fisheries Boards to achieve such provision.

## 1.5.4 Illegal Dumping

Due to the vast and rural nature of the Coillte forest estate, illegal dumping has become a major issue for Coillte with sites close to urban centres being particularly prone to this criminal activity. Illegal dumping in our forests is not just an unpleasant eyesore, it is an environmental hazard and causes serious problems to habitats, species, and human health. It can pollute rivers and drinking water sources, damage biodiversity and is a threat to both the people who live in the area and recreational users. In addition, it poses a health and safety risk to those staff and contractors who are tasked to remove this illegally dumped litter.

In order to deter illegal dumping Coillte install CCTV cameras and signage in illegal dumping hotspots and investigate all reports of dumping on our forest lands. When evidence is found at dumping sites, litter wardens issue fines and pursue prosecutions. Coillte also work closely with local authorities to seek prosecutions against those who are responsible for illegal dumping.

Coillte also participate in a number of community and local authority initiatives. Coillte would ask the pubic to be vigilant and report any suspected cases of illegal dumping to the authorities.

## 1.5.5 Forest Fires

Forest fires can have a number of serious impacts for Coillte. These include financial losses as well as having an impact on the wider forest industry by disrupting timber supplies from Coillte to the saw mills. There are significant re-establishment cost following a forest fire. There is also potential health and safety risk to emergency personnel, staff and contractors involved in fire control and to members of the public. In addition, environmental impacts include damage to recreation facilities and endangered species.

It is Coillte's policy to minimise areas damaged by fire with effective prevention and fire control measures. Forest fires can occur through the year but the risk is greatest during dry spells from March to June when ground vegetation is dormant and dry. Fire Plans are developed for all forest properties including a map showing access routes and assembly points for fire-fighting personnel, equipment and potential sources of water. As part of Coillte's health and safety programme all Coillte personnel and selected volunteers involved in fire-fighting duties must attend a one day Coilte fire training course. The one day course aims to equip everyone with the skills and knowledge required to carry out forest fighting duties in a safe and effective manner. On completion of training they will receive a certificate and a fire grab bag containing personal supplies relevant to firefighting. BAU Team Leaders have the authority to avail of helicopter services based on input from Operations Managers, and in consultation with National Estates Risk Manager, if necessary. Helicopters will be equipped with bambi buckets. A helicopter could be considered for a number of uses:

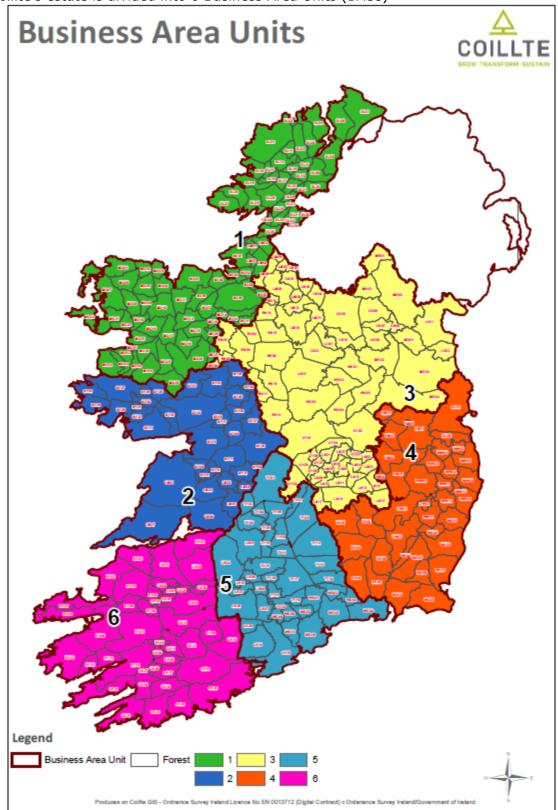
- Surveillance of fire
- Transportation of staff and equipment
- Fire fighting

Coillte would ask for vigilance from the public in relation to Forest fires and action if required by

- 1. Reporting directly to the emergency services any sightings of a fire
- 2. Reporting any suspicious activity in relation to fire or any knowledge of attempts to light a fire
- 3. Not lighting campfires or charcoal barbecue sets on Coillte property.

# 1.6 Coillte BAUs

Coillte's estate is divided into 6 Business Area Units (BAUs)



Coillte has developed plans for each of these BAUs, called Five Year Forest Plans which describe Coillte's forests and other assets in the area, and set out a vision for their management. The last planning cycle was for 2016-2020. This plan refers to the incoming planning cycle 2021-2025.

Coillte also convenes annual consultation meetings\* for each of its BAUs. Plans are discussed with stakeholders to help Coillte to understand social, recreational and environmental issues as well as opportunities and concerns in each BAU.

\*Due to health crisis in 2020, BAU consultation meetings could not be held. This will be reviewed in 2021 in line with government health advice

## **1.7** Summary on the Various Levels of Coillte Forest Management Planning

The **BAU Five Year Plan** sets out the economic, social and environmental strategies and priorities for the long and medium term in the BAU and gives a clear direction for the management of the forests at local level for the next 5 years. The plans are developed in consultation with a wide range of stakeholders both internal and external to the company. Input from external stakeholders (individuals, communities, NGOs and statutory bodies) are sought during the consultation process, feedback is considered and where feasible, is incorporated into the plans. The Forest Management Unit (FMU) planning requirement, for Forest Certification, is achieved through the BAU Five Year Plan process.

**Activity Pack** is built when site-level planning is initiated for activity within each Harvest Unit and describes how the plan is going to be implemented for the operation managers, workers and contractors. Social and environmental impacts, including consultation, are assessed through the environmental impact appraisal process and mitigation measures are written in each site management plan.

All levels of planning feed into the annual **BAU Operating Business Plan** and **Work Plan**. These plans focus on the tasks/targets to be achieved during the year and outline the necessary resources (financial and personnel) required.

The BAU is the Forest Management Unit and is built from smaller spatial entities the largest of these being the Forest Unit. Key activity levels within each Forest Unit are further broken down in Appendix V. Further to the appendix, a Webmap is available via our website to view areas with proposed Clearfells and areas which have the potential to be thinned in the review period.

# 2. About the Mid West BAU

# 2.1 The Mid West BAU

The Mid West BAU is one of 6 BAU's in Coillte CGA. It covers all areas of County Galway and County Clare. The BAU consists of 69,953 ha of mostly good productive forest land and also Farm Partnerships.

Forest properties are widespread throughout the BAU, with greatest forest area approximately 20,000 ha located in the Slieve Aughty mountains and Slieve Bernagh.

Climate is dominated by the Atlantic Ocean and the gulf stream which ensures we do not tend to have extremes in weather. With south-westerly winds from the Atlantic dominating, giving wind speeds of on average 7m/sec, rainfall averaging 2800mm per annum and an average temperature of 9 degrees Celsius.

Soil types of our forests comprise mainly of peat (69%), gleys (18%), podsols (7%), brown earth (6%). There is also small areas of marl.

Raised bogs have been developing for thousands of years and apart from botanical diversity, they hold a record of past climates and act as carbon sinks which help to reduce the impact of climate change. Due to their preservative properties, they can also hold intact archaeological remains which gives a glimpse into the past.

The largest biodiversity project to be under taken to date in this BAU was the Raised Bog Restoration Project. This project was jointly funded by DG- Environment and Coillte. Project number was LIFE 04 NAT/IE/00121 and focused on the restoration of 12 raised bog sites within the EU Natura 2000 network, with a total national project area of 571 Hectares. The raised bogs sites were selected on the basis of being within Special Areas of Conservation (SACs) as well as their potential for restoration. Ireland still retains some of the best examples of raised bog sites in Europe and many fine examples occur within the BAU.

In a continuance of the policy of raised bog restoration, the BAU will be focusing on future potential sites and seeking funding to support such worthwhile projects.

In addition to the raised bog project, over the last five years 551 Hectares of priority woodland habitat on Coillte property has been restored nationally, consisting of four woodland types. There are two site in this BAU, located at Attyslany and Castletaylor , where 102 Hectares were restored. This project was also jointly funded by DG-Environment and Coillte.

There is an extentive spread of lakes and river catchments located within the BAU. The main lakes being Lough Corrib, Orid Lough, Lough Shindilla, Lough Bofin, Ross Lake, Lough Derg, Lough Graney, Doolough, Lough Cutra and Lough Rea.

Within the rural areas of the BAU there has been a decrease in population of at least 50% since 1926. The area falls into the Western region and has attracted significant attention in the National Development Plan due to economic and structural disadvantage. The Connemara part of the area contains Ireland's largest Gaeltacht area.

## 2.2 Forests and Forest Products in the Mid West BAU

A map of Coillte's Forests in the Mid-West BAU can be viewed in Appendix VI.

During the 2015-2020 period, the BAU produced approximately 1.68 million cubic metres of wood (2020 estimate). This wood was primarily sold to the following sawmills : ECC, Murray's, Glennons, Woodfarm, Connolly, Curran, Laois, and Coolrain.

Pulp wood is supplied to 2 of our own boardmills, Medite in Clonmel and Smartply in Waterford.

## **Forest Products**

#### Private timber

Coillte is the largest producer and consumer of pulpwood in Ireland. Coillte's strategy is to supplement its own supply through the purchase of private timber, through various channels. For further information please check the Coillte website at www.coillte.ie

#### Farm Partnerships

This scheme is where Coillte and a farmer form a joint venture by agreement whereby Coillte plants and manages the plantation for the life of the crop; ownership of the land remains with the farmer. Currently we have 130 farm partnerships within the BAU. This number is not expected to increase in the lifetime of this plan, as we are no longer engaged in this area. We will continue to support our existing partners.

## 2.3 Community, Recreation and Tourism Facilities in the Mid-West BAU

Coillte has a long association with the communities, clubs and individuals who use our extensive forest network. The development of recreational facilities and activities in line with Coillte's Recreation policy are some of the many ways Coillte can contribute towards the "public good" value of the estate. This can be achieved through partnerships, permits and ongoing relationships that respects the sustainable use of our forests for future generations. The BAU recreational activities contribute to the social, environmental and economic life within the BAU boundaries.

Many Coillte forests in this BAU are expansive and offer multiple activities such as walking, hiking, multi access and long distance trails cycling on new bike trails, fishing, picnicking, watching wildlife, canoeing, field archaeology or simple enjoyment of the outdoors. There is considerable infrastructure in place and maintained by Coillte across the BAU to support these activities.

The BAU contains many areas for recreational activity of which are on the Coillte website. The main recreational areas that are highly used are Cratloe Wood, Gragans Wood, Cahermurphy, Ballycuggaran, Portumna Park, Monivea, Mountbellew Demesne, Kilcornan, Kilrush, Aghrane, Cong/Clonbur Woods and Inchagoill Island.

Portumna Forest Park is situated on the northern shore of Lough Derg. It strands 436 Hectares of Coillte property and provides an ideal setting for forest and lake side walks with observation points and a viewing tower. Within the site are the remains of a Cistercian Abbey dating to 15th Century. Over the past three years with 15 Km of surfaced trails suitable for family cycling and walking, have been upgraded with the help of funding from Fáilte Ireland. The multi access walkway which was developed in the park some years ago, was also linked to the town of Portumna by upgrading one of the existing roads within the park, with funding from Galway County Council and the local community. The facilities also include parking for 60 cars and toilets. Coillte are part of the Portumna 2030 vision in partnership with Galway County Council, Waterways Ireland, Failte Ireland, OPW where the group plan to revitalize Portumna as a major tourism destination in the future.

Coillte have been at the forefront in developing Ireland's first off-road cycle trails over recent years. The Derroura Mountain Bike Trail in North Connemara is another significant amenity in the BAU which has become very popular and is attracting record numbers of bikers.

There are a number of Way-marked ways passing through Coillte property and these include 'The Western Way', Sli Connemara', 'The East Clare Way', 'The Mid Clare Way' and 'The Suck Valley Way'.

The overall policy is to adequately maintain the existing sites on an annual basis with a strong emphasis on the "*leave no trace*" practice for our visitors

The BAU has also entered in to a number of partnership arrangements that have provided recreational facilities for local communities and restored old buildings. Examples of this would be the Walled Garden in Mountbellew, Playground in Cratloe and the recreational facilities

# at Cong/Clonbur Woods

Coillte actively engages with local communities and other partners to resource the management and maintenance of this valuable recreational offering.

# 2.4 Cultural and Archaeological Heritage in the Mid West BAU

Coillte is aware of some 258 archaeological sites and sites of cultural significance in its landholdings in the BAU. These monuments include megalithic tombs of different kinds, Ringforts Cashels and other enclosures and crannogs. A summary of archaeological sites in the BAU is provided in <u>Appendix I.</u>

With support and advice from the NPWS, Coillte has developed a Code of Practice in order to protect this archaeological and cultural heritage.

Many land acquisitions contain farmsteads and features representing rural life in the 19<sup>th</sup> and early 20<sup>th</sup> century. These are identified and protected within forest management practices and identified when proposals for sales are being developed. They are evaluated in terms of their social and historical value and a plan implemented for their preservation.

The BAU will continue to support sites of cultural heritage and will identify, protect and record all new items of heritage which are discovered on its lands.

## 2.5 Coillte Biodiversity within the Mid West BAU

Habitats and features of biodiversity value on the Coillte estate are protected during forest operations.

The table below shows that approx. 14,090 ha of Coillte land in the Mid West BAU is protected during operations or enhanced to increase its biodiversity value. This equates to approximately 20% of all Coillte land in the BAU.

Areas protected or managed for biodiversity are spread across the BAU area and vary widely, both in terms of their size and in terms of the habitat type present.

Broadly, there are three main types of site protected for biodiversity: Biodiversity Areas, Biodiversity Features and Riparian Buffers. Biodiversity Features and Riparian Buffers can occur anywhere on the estate, including within Biodiversity Areas, so there is some overlap between these three categorie

Bio Ref	Bio Ref Description	
Biodiversity Areas	Habitats that have particular value for nature or biodiversity.	10,601
Biodiversity Features	Small features (usually <2ha) that add biodiversity value to the forest stand, protected during forest operations	1,412
Riparian Buffer Strips	Strips of land that adjoin streams, rivers and lakes, and are managed for their protection.	3,166

(\*Overlap occurs between categories)

## **Biodiversity Areas**

Biodiversity areas are essentially habitats of nature conservation value that occur on the Coillte estate. They vary widely in terms of the habitat type present and in terms of their ecological value.

Coillte began the process of identifying and mapping habitats of nature conservation value on the estate in 2000. During 2001-2005, freelance ecologists were commissioned to complete this work.

During 2014 and 2015, Coillte developed a procedure called BioClass, which is used for classifying biodiversity areas according to their habitat type and overall ecological value. The BioClass procedure is based on national research on biodiversity in Irish forests. Freelance ecologists were

once again commissioned to review all biodiversity areas across the estate and apply the BioClass procedure. The benefits of BioClass are that the biodiversity information is summarised and provided to Coillte staff in a more accessible manner.

Approximately half of Coillte's biodiversity areas are forest habitats: native forests, broadleaves forests, mixed conifer-broadleaves and conifer forests.

And half are open habitats: mostly bogs and heaths, with some specialised habitats such as limestone pavement and coastal habitats.

Some biodiversity areas have very high ecological value and are significant at national or international level, while others are of moderate value and are significant at a more local level.

Each year, the sites of highest biodiversity value are targeted for monitoring and management activities. These sites are identified on a rolling programme each year.

## **Biodiversity Features**

Biodiversity features are small features that have value for biodiversity. They occur across the whole estate and are protected wherever they occur.

The types of biodiversity features that occur on Coillte sites include: small pockets of open habitat within the forest (usually heath, bog or small wetland); small stands of scrub (broadleaved scrub or open stands of poorly-grown conifers); locations of particular species of flora and fauna; veteran trees or deadwood.

Coillte staff and contractors continue to find, record and protect biodiversity features on operations sites.

## **Riparian Buffer Strips**

Riparian buffer strips are portions of Coillte sites that run alongside watercourses (rivers, streams or lakes). In all forest operations, the standard width of buffer strips is 10-15m. This width may be increased on certain site types. The creation and management of riparian buffer strips is described in guidance documents produced by the Forest Service of the Department of Agriculture, Food and the Marine.

The purpose of buffer strips is to protect watercourses from any damage that may arise during forest operations. Conifer trees that were planted in riparian buffer strips in the long-distant past (when forestry policy was were very different to today) are removed and the strip is either left open to revegetate naturally. Sometimes, clumps of native broadleaves are manually planted in the buffer strip.

Over time, the buffer strips develop into open habitat or scrub alongside the watercourse or lake, and have considerable wildlife value. As with the biodiversity features, the area of riparian buffers increases over time, as more are mapped on operations sites and converted to open habitat and/or scrub.

## 2.6 High Conservation Value Forests (HCVF) within the Mid West BAU

Coillte's certification process requires that we identify areas of high conservation value forests (HCVF) across the forest estate. High conservation value forests (HCVF) are areas, not necessarily under forest, that are nationally important for nature conservation and have recognised conservation values associated with them. Two high conservation values have been identified for Coillte forest lands, namely:

- 1. Forest areas containing globally, regionally or nationally significant concentrations of biodiversity values;
- 2. forest areas that are in or contain rare, threatened or endangered ecosystems.

In Ireland, HCVF is defined as sites that have a statutory designation for nature conservation, either nationally under the Wildlife Act as Natural Heritage Areas (NHA) or under European Law (Habitats Directive) as Special Areas of Conservation (SAC) or Special Protection Areas for birds (SPA).

HCVF areas may be quite large, such as Special Protection Areas in the west of Ireland for hen harrier conservation, or they may be quite small such as an old house within a forest which hosts an important roosting site for bats. They may also occur on non-forested lands such as the Atlantic blanket bogs in the west and the raised bogs of the Midlands.

All management operations in HCVF areas are designed to maintain and/or enhance the designated conservation value and operations are further managed using the precautionary principle.

The table below shows statutory designated areas and HCVF in the Mid-West BAU. Areas shown are in hectares (Ha).

Designation	Area (ha on Coillte lands)
HCVF	41,809
NHA* – Natural Heritage Area	1,252
SAC* - Special Area of Conservation	3,950
SPA* – Special Protection Area	27,400
Nature Reserve	107
pNHA	2,560

(\*Overlap occurs between categories)

# 2.7 Species and Habitats in the Mid West BAU

A range of non-forest habitats of special nature conservation value occur on Coillte land in this BAU, primarily these are blanket bog, raised bog, fens, limestone pavement and turloughs.

Notable mammals in the area include the Lesser Horseshoe Bat, Pine Marten, Badger and Red Squirrel

To date a total of 1167 ha has been restored in BAU 2 under the EU LIFE-Nature Programme (bog / native woodland).

The most significant and extensive habitats of nature conservation value occurring in the BAU are listed in <u>Appendix II</u> and are Annex 1 habitats in the EU Habitats Directive.

#### 2.8 Invasive Species

Within the BAU there are a number of species that are not native to Ireland and which are capable of having a negative effect on native biodiversity. Most notable from a Coillte point of view are Rhododendron which is a significant issue on our properties.

In line with international best practice, when controlling invasive species (including Rhododendron), the BAUs resources are focused on priority sites based on:

- 1. The site's uniqueness (e.g. whether or not they are Priority habitats, as per EU Habitats directive),
- 2. Whether the presence of Rhododendron is likely to facilitate the spread of the exotic disease *Phytophthora ramorum*,
- 3. The site's intrinsic ecological/biodiversity value (e.g. are they High Conservation Value Forests or Old Woodland Sites)
- 4. The social value of the forest (e.g. the extent to which the forest is used as a recreational facility/proximity to urban population).

## 2.9 Water Quality and Protection in the Mid West BAU

Water quality is one of the key indicators of the health of the environment and as such must feature significantly in the BAU operational plans.

Careful planning to avoid or mitigate future potential impacts from operations must be a key consideration in the planning of future activities within the BAU.

The main Water Management Units (WMU) in the BAU are the Clare River, Clarinbridge, Corrib Fergus, Galway Coast, Inagh, Kilary HAbour, Kinvara, Lough Derg, Mask, South Clare/Shannon Estuary, Suck and West Galway WMU. The identification of these Management Units within the BAU will be an effective tool in liaising with the relevant Statutory Authorities on water management under the water framework directive.

There is an extensive spread of lakes and river catchments located within the BAU. The main lakes being Lough Corrib, OOrid Lough, Lough Shindilla, Lough Bofin, Ross Lake, Lough Derg, Lough Graney, Doolough, Lough Cutra and Lough Rea.

In terms of rivers, the BAU is located within the Western and Shannon River Basins Districts, with the WRB having the largest impact. The main rivers are, Corrib, Ballinahinch Owenriff, Owenboy, Owengarve, Graney, Derrywee, Boleyneendorrish, Woodford, Fergus, Doonbeg, Hind, Suck, Dunkellin and Clare The rivers and lakes of the area support important salmon and trout fisheries and this is important to the local economy.

There are four catchments designated SACs for the fresh water pearl mussel (Margaritifera, margaritifera), Bundorragha, Corrib, Dawros and Cloon with the first three being currently rated amongst the Top 8 in Europe in terms of the pearl mussel habitats.

Coillte actively plays its part in protecting the water bodies water quality. Prior to the commencement of all high impact forest operations, an environmental risk assessment (ERA) is conducted whereby all important aquatic zones (as defined by the Forest Service Guidelines) and permanent relevant watercourses draining the proposed operations area are noted and mitigation measures listed to ensure protection of the waters. It is at this stage, the requirement for the establishment of water protection areas (buffer zones), if not already in-situ, will be stipulated for all watercourses. Reference will be made on how the trees are to be removed and prohibition of machinery movement in the buffer zones during forest operations.

If the proposed 'high impact' forest operations site is judged to be water sensitive, a water monitoring programme will be put in place. This will comprise of daily visual assessment and recording of surface waters draining the site during operations and the immediate adoption of appropriate contingency measures where discolouration of the water is observed. On the most sensitive sites, this monitoring process is backed up with short-term water sampling. Typically, this sampling would be of short to mid duration, lasting a few weeks to several months, depending on the duration of the forest operation. Sampling consists of taking samples from the main tributaries draining the forest site, before, during and after operations are completed.

The adherence to the EU Water Framework and Habitats Directives, has significant implications for forest management in the BAU. It highlights the potential pressures of forests on water quality and increased risks from erosion and sedimentation. The need to move away from monoculture blocks of forests towards restructured forest stands has been recognised in the BAU. When restocking after clear felling, an extensive network of new buffer zones will be established to protect adjoining watercourses. Drainage and cultivation practices on these sites are also designed to minimise their impact on local water. Coillte will continue to work closely with the relevant statutory bodies and assist where possible with their water and fishery rehabilitation plans.

## 2.9 Forest Management Challenges

Coillte's Mid West BAU faces a number of challenges in relation to managing its forests effectively for production and for their recreational and social benefits. Over the past 5 years these have included:

- o security
- illegal dumping

- o litter
- o illegal use by motorized vehicles
- inappropriate recreation activities
- o anti-social behaviour & fire damage
- illegal trespass.

To address these challenges Coillte has introduced a set of bye-laws to assist in controlling these activities and Coillte will work with the relevant authorities and local communities to control these activities.

#### 2.9.1 Deer Management

Wild deer on Coillte's estate managed in accordance with accepted principles of Sustainable Deer Management (SDM) whereby, the conservation, control and use of the species will be balanced in order to achieve an integrated and collaborative solution to achieving viable deer populations across the Coillte estate at levels which are in harmony with their environment. To this end Coillte maintain Deer Management Plans (DMP) for all areas where deer are present. Coillte's summary deer management policy can be viewed here **Deer Management Policy**. As part of planned work for 2021, Coillte's Deer Oversight Group will review and update our current deer management policy and all supporting documentation.

Wild deer are present on over 60% of the Coillte estate. Through browsing and bark-stripping trees, deer can have a considerable negative impact on any tree crop and on tree species selection as well as the quality, yield and survival of forest crops. Deer can also impact land use objectives on neighbouring lands and can be a major health and safety hazard, particularly on public roads.

Deer are wild animals free to roam across large areas of multiple land ownerships. They are a protected species, and one which attracts considerable attention and differing views as to how they should be managed. A key aspect of successful deer management is establishing a collaborative approach between all key stakeholders within the deer's range at landscape level. A considerable element of this process is the acceptance of shared responsibility by all landowners in the area of their role to ensure the effective management of the deer utilising their lands.

Coillte have demonstrated considerable commitment and leadership in recent years in developing collaborative deer management and the establishment of training standards for deer hunters. At National level the company was instrumental in the establishment the Hunter Competence Assessment programme and the Irish Deer Management Forum (a group which has been disbanded since the retirement of its Chairperson and which Coillte wish to re-instate). At Regional and local level Coillte are active participants in a number of deer management partnerships and groups.

The impacts to Coillte's crops are generally localised, predominately in areas with high deer density. A breakdown of deer species abundance has been gathered countrywide coupled with damage inflicted on crops. Damage is mainly confined to the browsing of broadleaved trees and some more palatable conifers such as Scots pine, Douglas fir, larch and Norway spruce. Deer populations are principally controlled through the issue of hunting licences.

Deer management in Coillte is coordinated nationally through a new deer oversight group which was established in 2020. This group is comprised of staff from Estates, Operations, Public Relations and Recreation.

# 3. The Five Year Forest Plan – Mid West BAU

We are very fortunate in the BAU in the richness and pristine quality of much of our environment, our wild natural resources and the presence of habitats and landscapes that are cherished both at home and internationally. We aim to maintain and enhance these assets while balancing the requirement to realise for the state and its people the enormous investment that has been made in Irish forestry over the years.

# 3.1 Vision

The long-term vision for the BAU is of forestry management at an intensity that is appropriate to the environmental sensitivity and productivity of its land resource. By adopting policies that ensure our efforts are concentrated on timber production in some areas and on habitat restoration and recreational activities in other areas, we will maximise the benefits to the environment, local communities and the timber processing industry.

This vision includes:

- forestry will be a vibrant industry in the area, integrated into the local economy, providing employment opportunities in the forest, the timber industry and in many down-stream activities;
- a diverse range of species;
- natural and semi-natural habitats are protected and enhanced through appropriate management;
- there is continuity of forest habitat for rare and threatened species;
- the public will gain health and well-being benefits from enjoying a range of recreation activities in the forests.
- forest recreational sites will be a part of the tourism infrastructure and will be an important contributor to the tourism economy;
- there will be a shared vision between the BAU and local communities on expectations from the forests and how they are managed.
- Develop renewable energy projects in specific areas on our lands in consultation with the local community and the public.

# 3.2 The Forest Resource and the Timber Business

Coillte is committed to sustainable forest management of its estate. The essence of sustainability is to ensure that the forest resource is managed responsibly and that the forest resource will grow over time. Coillte's forest planning systems ensure that tree harvesting can occur at a rate that permits the forest resource to continue to grow.

## The Coillte Estate

It is Coillte's policy to achieve the maximum volume potential of the estate consistent with sustainable forest management principles (see Section 4).

## **Key Objective 1**

In the Mid West BAU, Coillte aims to produce approximately 2,329,582 cubic metres of wood from its forests between 2021 and 2025.

 $2,005,650m^3$  of this will be provided through felling and  $323,932m^3$  will be achieved through thinning.

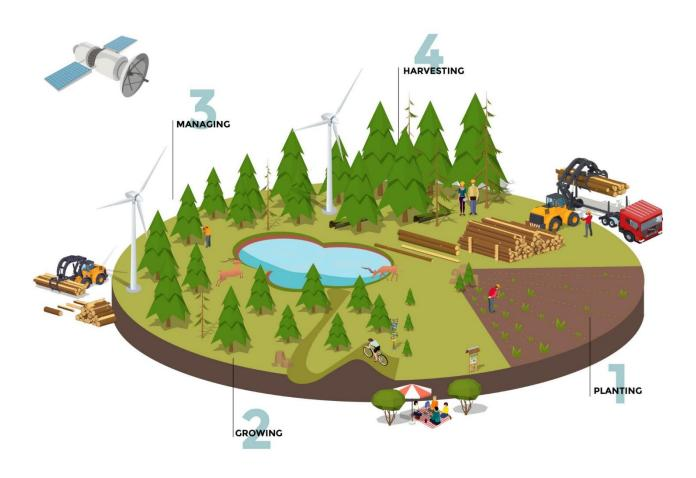


Figure 1: The Forest Cycle

Timber supply comes from two main sources, clear felling and thinning.

- Clearfell is the most common silvicultural system used in Ireland and the UK due to the prevailing forest culture and has predominated over the past century characterized by the establishment of new forest plantations. The extent of clear felling annually is strictly controlled both externally and internally. Externally, the extent of annual clear felling is subject to statutory control by the Forest Service. Internally, control is exercised by the Coillte policy of 'Sustained Yield'. Sustained yield allows our forests to grow and be harvested at a level that is capable of providing a continuous supply of timber for current and future generations. Coillte has introduced a number of Low Impact Silvicultural Systems (LISS) which will apply to some forests in the area. The clear fell system will, however, remain the dominant silvicultural system in the BAU during the plan period. This involves the removal of all marketable trees from an area at the end of the rotation (usually at between 35 to 45 years of age). Due to the poor fertility and the exposed and unstable nature of our sites there is very little scope for alternative systems that remove mature trees more gradually. At clearfell time considerable effort is now put into adjusting felling coupe size and shape to satisfy both environmental and landscape design purposes. Low Impact Silvicultural Systems (LISS) such as 'Small Coupe Felling', 'Change to Broadleaf' and 'Continuous Cover Forestry' are in use in the BAU and it is intended to expand this level where possible during the plan period.
- Thinning is also a natural part of forest management and it involves staged removals of a
  proportion of trees in a forest over a rotation, and it is a necessary part of standard forestry
  practice worldwide. Thinning improves the quality of the forest by regulating the space and light
  provided to trees as they grow. In line with international best practices, Coillte aims to thin

where possible all forests to maximise the quality and volume returns from the estate. Thinning will only occur where the practice can be sustained, namely in forests with no stability threat from high winds. High winds and exposure in the BAU is a limiting factor to thinning and consequently thinning is effectively concentrated in certain areas of the BAU where it is not as exposed and deemed to be more stable. Historically, because of stability concerns, there is limited standard thinning prescriptions used in this BAU with most thinning events having 2 or 3 interventions. The experience in the BAU to date is that thinning interventions of 3 or more often result in wind blow and are therefore not recommended in certain areas of the BAU.

All felling is controlled by the Forest Service which issues felling licences as appropriate under the Revised 2014 Forestry Act. Coillte will ensure that all harvesting operations meet Forest Service license requirements and are planned at site level, with full assessment of environmental impact, landscape sensitivity, local consultation requirements and relevant site issues.

All felling proposals for either clear felling or thinning will be consulted on in advance with local authorities, Inland Fisheries Ireland and also the National Parks and Wildlife Service; their recommendations are then fully considered. BAU outlines a list, maintained on the Coillte website, of the clearfell and regeneration plans for the following year and notifies stakeholders annually. In addition, Coillte provides a Webmap which is accessible by the public from the Coillte website which shows indicative forest areas where harvesting will occur during the five year plan.

## New planting and replanting

Under the terms of felling licences, Coillte will fulfil its obligations to replant clearfell areas.

#### **Key Objective 2**

In the Mid West BAU, Coillte aims to replant approximately 7,160 hectares of forest by 2025.

## **Forest Roads**

Forest Roads are an essential element of forest infrastructure. They provide access for management, harvesting and transport of timber and enhance the recreational potential of forests. A number of kilometres of new road are constructed each year in the Mid-West BAU and there is also the need for maintenance of the existing road network. Our policy is to give each local authority a schedule of areas for harvesting and associated timber volumes, for the next five years and agree designated timber haulage routes with them. Our engineering staff has indicated the optimum layout of our road network and we are gradually extending the roads to this point. This work is ongoing and will not be complete within the timeframe of this plan.

The priority for the road infrastructure over the duration of this plan is to;

- Construct 72km of new roads in our forests
- maintain the existing road infrastructure

develop road access to areas that are currently inaccessible

#### **Key Objective 3**

In the Mid West BAU, Coillte aims to construct 72 km of new Forest Roads by 2025.

## Factors affecting timber supply

A number of considerations affect the volume of timber that Coillte can achieve from its forests:

- Accessing timber crops can be challenging with both internal (right-of-way issues, poor internal access) and external (right-of-way issues, the state and nature of county council roads/bridges etc.). To address the access issue a list of all difficult areas is currently compiled and these will be prioritised on the basis of timber supply and a plan put in place to address these issues by assigning relevant personnel. The BAU will consider the use of partnerships to help resolve/contribute to access difficulties on a site by site basis. In addition, a review of the road infrastructure will occur and all new haulage routes will be identified in conjunction with Clare/Galway Co Councils with a view to improving access.
- **Nutrient deficiencies** The Mid-West BAU has a considerable amount of Sitka spruce forests which are not reaching maturity due to nutrient deficiency otherwise known as 'in check'. The majority of these forests were planted in the 1980's and 1990's. Improving the productivity of the forest estate is a strategic goal for Coillte and is also identified in the Forest Service Code of Best Forest Practice. Productivity can be improved through fertilizer application to support sites to reach their full potential growth yield. Fertilizer may be applied manually but for large areas fertilizer application by helicopter can be considered. Aerial fertilization in this manner is only permitted under licence by the Forest Service and after strict nutrient composition and environmental assessments have been completed. The Forest Service will facilitate aerial fertilization to occur where it is deemed silviculturally appropriate to do so and where no undue threat to the environment will occur.
- In the Mid-West BAU, reviews are conducted to check 'in check' forests for their suitability for fertilisation. This encompasses environmental sensitivities and an economic cost/benefit analysis along with the necessary foliage analysis. If the silvicultural argument is strong in terms of fertilisation we will proceed to apply for a licence to aerial fertilise those areas in and conduct consultation with all relevant bodies with regard to safeguarding watercourses and comply fully with Forest Service guidelines on aerial fertilisation. Coillte will continue to evaluate other ground based alternatives on an ongoing basis. In addition, to reduce if not eliminate future fertilisation programmes, a more cautious species selection is being applied with the less nutrient demanding lodgepole pine conifer species now being the primary species in the BAU.
- Meeting increasingly challenging environmental standards requires Coillte to review its practices and assess the risks on a regular basis. Coillte has achieved Forest Stewardship Council (FSC) and Programme for the Endorsement of Forest Certification Schemes (PEFC) forest management certification and is committed to ensuring there is continual professional development and refresher training for all staff, personnel and contractors to ensure a high environmental awareness and work standard is maintained. This will incorporate a wide range of training days and courses on all environmental issues and continued co-operation with all statutory stakeholders.
- The provision of a harvesting infrastructure that can respond to the environmental challenges will require ongoing training and monitoring of contractors and engaging in all relevant updates on developments in harvesting technology and machine capabilities. This is seen as a central requirement for all contractors wishing to operate in the Midlands BAU.

## Farm Partnerships

In relation to existing farm partnerships Coillte will:

- develop 10 year plans for farm partnerships that have been in existence for 10 years
- hold annual management meetings with farm partners.
- thin farm partnership sites regularly and on time. (ensuring all regulatory processes are adhered to)
- carry out an inventory on farm partnership sites.
- Construct roads for timber extraction where needed. (allowing for completion of road grant application process)

#### **Key Objective 4**

#### In the Mid-West BAU, Coillte aims to manages its 130 Farm Partnerships

#### **Overall production targets in the Mid-West BAU 2021- 2025**

Coillte's proposed operating targets for the Mid-West BAU for the period of the plan- 2021-2025 are summarised in the table below.

#### Mid West BAU main Coillte production targets 2021 – 2025<sup>4</sup>

Annual Totals					
Year	2021	2022	2023	2024	2025
Establishment	-	-		-	-
Planting (ha)					
Regeneration planting (r/f)	1550	1400	1400	1405	1405
(Replanting after felling) .	1550	1400	1400	1405	1405
Total Planting					
Harvesting Programme					
Harvest categories (000m3)					
Thinnings	62	66	66	66	65
Regeneration felling (P,C,W) felling	382	382	429	383	430
Total	444	448	495	449	495
Felling area (ha)	832	807	962	802	983
Roading Programme					
Roading (km)					
New	26	14	19	17	13
Upgrading	29	28	27	25	24
Total	55	42	46	42	37

#### 3.3 Coillte's Non-timber Businesses in Mid-West BAU

#### 3.3.1 Renewable Energy Projects

Coillte is developing renewable energy projects both on its own, in conjunction with co-development partners and with third party developers who require land rights from Coillte in order to facilitate developments. In working to realise the potential of its estate for renewable energy development, Coillte carefully considers the social, economic and environmental impact a project may have on the surrounding area.

Coillte has been exploring a range of partnerships and/or joint venture models in relation to its future renewable energy ambitions. Having considered its strategic options in 2018, Coillte has now decided to establish a formal development partnership with ESB, in the form a new standalone renewable energy company. It is expected to establish this development company (DevCO) in 2021.

Coillte adopts a best in class approach to the estate screening for its wind energy projects. This includes a holistic overview of a proposed site and its suitability to accommodate a potential wind farm. At a very early stage an environmental impact appraisal is undertaken. All third party energy

<sup>&</sup>lt;sup>4</sup> Source: Forecast 2016 – 2035 obtained from Coillte Strategic Plan. Actual volumes may vary resulting from an annual refresh of the strategic plan. On an annual basis, over the plan period, Coillte will identify and publish areas where significant differences occur to figures originally published.

interests for the sale/lease of turbine areas or access requirements also follow a screening exercise approval process.

It is important to note that Coillte is not a Planning Authority for the purposes of undertaking an Environmental Impact Assessment and granting planning permission in accordance with the Irish Planning and Development Acts (as amended). In the interests of proper planning and sustainable development, the suitability of wind farm development proposals on Coillte property is a matter for the relevant Planning Authority.

Within this Five Year Forest Plan period, Coillte proposes to continue to investigate wind farm proposals and where appropriate continue to facilitate third party requests. Coillte's interests in projects developed by Coillte or in partnership will transfer to DevCo once that company is established.

The following projects are planned for progression on the Coillte estate within this BAU\*:

Proposed Coillte / Co Development projects on Coillte estate in BAU 2 – correct as at January 2021			
Name of Project	Location	Status	No. of wind turbines/(MW)
Galway Wind Park 3	Galway	Pre-planning (SSE Co Dev)	TBD
Carrownagowan	Clare	Planning submitted	19
Cahermurphy	Clare	Planning submitted (MCRE Co Dev)	10
Total	TBD		

# Proposed third party planning permitted wind turbines on Coillte estate - correct as at January 2021

Name of Wind Location Farm		Status	No. of wind turbines
Ardderroo Cloosh Forest, Co. Galway		Planning permitted	25
Total	25		

Over the course of this plan period, Coillte and at a later point DevCo will continue to seek out opportunities for small, medium and large scale renewable energy developments on sites that are either designated as being open for consideration or suitable for this type of development. Coillte will also continue to facilitate third party developments where appropriate. In all instances, Coillte will avoid significant impacts on nationally designated sites, protected habitats, Coillte's own biodiversity areas, receiving waters and high conservation value forest areas.

Depending on project specific circumstances, turbulence felling or the realisation of relevant habitat management plans may be required as part of that project. In all relevant instances, turbulence felling will be kept to a minimum and only occur where it is required in order to ensure the safe and efficient operation of a wind farm project. In all instances where premature felling is required, Forest Service requirements regarding the provision of replacement lands will be complied with and for turbulence felled areas, a restocking management plan will be implemented that will involve the re-establishment those areas in place of the crop that is felled.

\* Please note project details provided are subject to change and will be updated if required during completion of final plans.

#### **Key Objective 5**

In the Mid-West BAU, Coillte aims to develop/facilitate the development of 4 renewable energy projects in the period to 2025 and will continue to investigate and pursue other opportunities in this area during that period

#### **Biomass Production**

Coillte will consider renewable heat supply opportunities as they arise.

#### 3.3.2 Land Sales and Development

Each year the BAU sells, leases or develops a limited area of land, for purposes other than forestry. Most sales are made in response to local demand and typically comprise house sites, isolated dwelling houses, small outlying forest properties, small areas of forest to neighbouring land owners, gravel pits, land to local authorities for infrastructure projects and land for development. Properties sold are those where their value greatly exceeds their value for forestry purposes. A signing-off committee within the company considers all land sales, with larger sales requiring the approval of the Board of Directors. Joint development approaches with local communities are favoured.

It is important to note that no development or lease of lands will be entered into until the consultation/planning process is completed. This includes consultation in particular with local people and communities.

In the course of the period of this plan, properties will be identified which are considered suitable for sale or lease and we will endeavour to consult with the people likely to be affected as these arise.

Coillte also recognises the importance of having its property portfolio registered on the Land Register maintained by the PRA. Coillte will continue to work with the PRA and relevant parties in this regard.

#### 3.3.3 Licensed Use of Coillte Lands

Coillte allows permissive access to all of its lands for walking, except those areas closed from time to time for operational purposes. Cycling is allowed on trails and in areas specifically designated for cycling. And all other recreational activities are managed under a licencing process. These activities can be undertaken groups or individuals for both recreational purposes and as a commercial activity. Examples of such activities are mountain-bike events, shooting, pony trekking, off-road driving, orienteering and others as requested. Fees may be applied to licenced events and activities.

The position in regard to these activities is that permission is given under written licence from Coillte. The licence is the formal permission allowing the activity to take place on Coillte lands. It contains a number of conditions and requirements for insurance cover and some of these conditions are specific to the activity and the particular location. Responsibility for issuing the licence, management, processing and safekeeping, rests with the manager at each location. A fee based on the activity is charged for each licence. All the information is available at this location <u>Coillte Recreation Permit</u>

#### 3.3.3.1 Licensed Hunting

Game hunting and deer stalking are amongst the oldest forms of forest recreation and continue to be legally enjoyed by many people across the country. Respecting the traditional nature of this activity and recognising the social, environmental and economic benefits which hunting can have, Coillte may permit certain types of hunting on designated areas of the estate. This is in line with Coillte's <u>Recreation Policy</u>, and Deer Management Policy as well as supporting the principles of multiple use forestry.

Hunting is managed and regulated through the issue of licences which are subject to open public

tender. Available areas are advertised bi-annually via the company's website. Tender bids are evaluated by the relevant BAU personnel in accordance with a standard scoring matrix which acknowledges the annual fee offered, the applicant's previous experience, their commitment to safety, as well as environmental and local interest considerations. Coillte is moving toward a position whereby only persons who have completed an approved competence assessment will be permitted to hunt on its lands. Currently this is a mandatory requirement for all those intending to hunt wild deer.

Coillte have produced a Code of Practice which establishes minimum standards expected of all persons engaged in these activities alongside compliance with licence conditions and national legislation. All of the necessary information on hunting is located here <u>Coillte Hunting Licences</u>

## 3.4 Community, Recreation BAU and Tourism Proposals

Coillte's proposed recreation priorities for the Mid-West BAU between 2021 and 2025 include:

- engaging with local community groups and where possible agreeing partnership arrangements for the maintenance and enhancement of existing facilities and possible development of new ones.
- managing and maintaining all existing recreation sites including Way Marked Ways to the highest standards.
- managing unauthorised usage of the recreation infrastructure in line with best management practice and security policy.
- sourcing funding and developing new infrastructure including 'access for all' on a based on needs identified in conjunction with stakeholders and funding agencies and to enhance local tourism potential.
- Continuing our exploration of the development of amenities with Clare/Galway County Council, Town Council, Heritage Council, Trails groups and Community Groups

#### **Key Objective 6**

In the Mid West BAU, Coillte aims to:

- Provide a high quality recreation offering to the public.
- Maintain all existing recreation sites to the highest standards.
- Work in partnership with proactive communities to upgrade amenity sites

#### 3.5 Cultural Heritage and Archaeology Measures in the Mid West BAU

Coillte has a duty to respect the archaeological and cultural heritage attached to our estate. With support and advice from the NPWS we have developed a code of practice in order to protect our archaeological and cultural heritage.

The BAU will continue to protect archaeological sites on its lands and to note any new sites located during surveys. All recorded archaeological monuments are highlighted during the planning stage of operations. They are identified and fenced off on site by the forest manager to ensure their protection. Pedestrian access from the nearest public road is provided for such sites. Unrecorded archaeological monuments when located are immediately protected and reported to the Environmental Officer. The Forest Service Archaeologist is also notified who advises accordingly. The BAU will continue to support sites of cultural and literary heritage and will identify, protect and record all new items of heritage which are discovered on our lands.

#### 3.6 Environmental Enhancement Measures

The following environmental enhancement measures are proposed for the period 2021 - 2025

- Create a linked series of Buffer/ Riparian zones along water courses
- Continued work on Life sites, Millennium woods & Native Woodlands Sites
- Continue enhancement of Old Woodland Sites.
- Protection of Hen Harrier nesting sites and Merlin habitats
- Continue to work with Statutory Organisations in relation to designated species and habitats

## **3.6.1** Diversification of Species

Coillte policy is to encourage species diversification in order to maintain and enhance the productive potential of its estate and to increase biodiversity in its forests.

To reduce or eliminate the need for artificial fertilisation programmes, a more cautious species selection is being applied within the BAU, so that the species planted will not need supplementary fertiliser over its rotation. This effectively means we are pursuing a policy of planting lodgepole pine or pine/spruce mixtures on the low yielding sensitive sites. Diverse conifer species such as Scots pine can also be used in areas of shallow peat. Riparian zones are either left as open space or planted with suitable native broadleaf species.

#### 3.6.2 Practicing Low Impact Silvicultural Systems (LISS)

The selection of a silvicultural system on a forest site will be based on a number of different factors. The decisions will be based on: site stability, the management objective of the site (i.e. timber production or biodiversity), and the surrounding landscape.

The list below explains the area where the various silvicultural systems that collectively are known as low impact silvicultural systems (LISS) can be adopted. Low Impact Silviculture Systems such as Continuous Cover Forestry, are regarded as alternative methods of Silvicultural management to clearfelling. The introduction of LISS systems are very site specific and can only be achieved gradually and can take up to a rotation length to complete.

#### Some examples of sites on Coillte Estate managed under LISS

- 1. Old Woodland Sites (OWS)
- 2. Some broadleaf High Forest (BHF) stands.
- 3. Amenity sites
- 4. Biodiversity Areas where current or target habitat is woodland where appropriate according to Biodiversity Management Plan
- Biodiversity areas currently listed for management under LISS, where silvicultural system equals Small Coup Felling (SCF), Continuous Cover Forestry (CCF), Long Term Retention (LTR), Natural Regeneration (NRE)
- 6. CCF demonstration sites
- 7. Scots pine stands, where stability and vegetation provides for Natural regeneration

#### **Key Objective 7**

In the Mid West BAU, Coillte aims to maintain the current percentage of broadleaves in the BAU.

#### Biodiversity

At present 20% of the Coillte land area in the Mid West BAU is designated and managed for biodiversity.

Principal methods of retaining biodiversity in the BAU will include:

• **Retention of Old Woodland Sites.** (OWS) which have supported woodland cover since at least 1830 and which have particular importance as reservoirs of native biodiversity. The BAU has 2,887 ha identified as old woodland. This represents 11% of the total OWS on Coillte land in the BAU. Appropriate management measures, which includes assessing the value of any OWS before felling and high impact operations to determine if they should be designated as high nature value forests.

As a result of Phase 1 of our public consultation in relation to updating our plans Coillte will, during the course of the current plan period, include in our plans the completion of the inventory of ancient woodlands on the Coillte estate, and of assessing those sites in terms of their nature conservation value.

• **Continuing the Introduction of Riparian Buffer Zones** as part of the planning process along all permanent watercourses, typically these will consist of a 10m unplanted strip on either side of the watercourse, and possible a narrow strip of broadleaves outside of this. Aquatic buffer zones are established primarily for water protection purposes, and not for timber production.

• **Retaining Dead Wood** in all forests managed by Coillte, consistent with health and safety requirements. Ecologically, dead trees are as important as live ones in natural forest ecosystems. They are important structural elements in forest, providing a wide range of decay classes, which support a wide range of invertebrate and vertebrate animals and epiphytic and saprophytic plants and fungi. Dead and decaying wood can provide habitats for more than one-fifth of the woodland fauna. In the UK, 34% of scarce invertebrates depend upon dead wood. Dead and decaying wood also influences the flow rate and organic debris in forest streams and rivers. The intention is that the concentration of deadwood will be the highest in semi-natural woodlands (old woodland sites and broadleaved stands) where large trees will be allowed to grow old and die off on site. On all sites being surveyed by inventory staff, deadwood stems are being recorded.

- Carrying out survey and monitoring of important species and habitats, and of water quality to ensure that we are making progress.
- Participating in biodiversity action plans for priority species and habitats in partnership with others.
- Long term water quality improvement through changes in practice and the reduction in use of chemicals
- Monitoring sites that were the subject of EU LIFE projects during the period of the last BAU strategic plan, and engaging with partners in developing new habitat management projects.
- Controlling invasive species (such as Rhododendron) on the Coillte estate, through planting of appropriate species.
- Coillte are committed to implementing a maintenance program for the native woodland sites over the duration of the plan.

## **Key Objective 8**

In the Mid-West BAU, Coillte aims to review, manage and maintain the areas of biodiversity.

# 4. Sustainable Forest Management Policies and Proposals

Coillte manages its forests to  $FSC^{\mathbb{R}}$  and  $PEFC^{TM}$  Forest Certification Standards, and ISO 45001 (Health and Safety Standard).

# 4.1 Using Forest Design

The BAU recognises its responsibilities to ensure that its forests are planned and managed in a manner that enhances the landscape. BAU team members have been trained in forest landscape techniques and design. All of the forests (and associated properties) have been given a landscape sensitivity designation of high, medium or low. Each forest therefore requires attention to a greater or lesser extent based on these ratings. The production and implementation of a landscape plan is a constantly evolving process which is under continuous review.

A number of factors will be addressed when drawing up a landscape plan. Felling coupe size is one of the most important of these. As a general rule felling coupes adhere to Forest Service regulatory guidelines, at the time of publishing is a maximum of 25ha. To this extent, BAU team members have identified coupes which were greater than 25ha and redesigned/restructured these areas as necessary. There may be situations where felling coupes of greater than 25ha will be necessary, and these will be treated on an individual basis, with the appropriate assessment and consultation process carried out prior to any felling taking place. Other factors and constraints which need to be considered are; age and structural diversity, limited species selection, soil type, windthrow risk, elevation, deer abundance and buffer zone management. These factors are by no means exhaustive. For example, in recent times the disease Phytophthora ramorum has spread in certain locations in Ireland. The disease can kill Larch species, which was always considered a valuable species in terms of providing colour in a landscape. While the disease has not been detected in the BAU as yet, it will have a major impact on species selection when planning landscape design.

Given the high occurrence of streams and waterways in the forests in this BAU, much of our forest design plan centres around buffer and riparian zone management. As current coniferous crops are clear felled, opportunities arise to create riparian areas both within and around the forest properties. These new areas will be managed as areas of open space.

# 4.2 Water Protection

Coillte's approach in protecting water quality and other environmental receptors is outlined in our SOP-023 ERA Procedure for Site Operations. This document sets out our standardised procedure in minimising the impacts of forest operations on water quality.

This procedure incorporates adherence to the Forest Service – Department of Agriculture, Food and Marine, Code of Best Forest Practice, which includes a series of Requirements, Guidelines and Notes. Relevant water protection guidelines include Environmental Requirements for Afforestation, December 2016, Standards for Felling & Reforestation (Interim), October 2019, Draft Plan for Forests & Freshwater Pearl Mussel and updated Information Notes on Appropriate Assessment Procedure and completion of Natura Impact Statements (NIS) and regulatory licence/permit conditions pertaining to specified forest operations.

Through the implementation of the ERA procedure under the Environment Management System, the most sensitive sites are identified and additional mitigation measures above and beyond to what is routinely adopted are recorded and implemented during the course of the forest operations.

Amongst the suite of mitigation measures that can be selected by the forest operations manager, one of the most important is the establishment of buffer zones on all significant watercourses within the forest. If not already in place from the time the forest was initially planted, a naturally vegetated buffer zone should be established either at thinning or clearfell & restock stage. On very sensitive sites, such as in the prioritised Top 8 Freshwater Pearl Mussel Catchments, the buffer zones are actively managed and small groups of native broadleaves are planted to hasten the development of a mixed open space/scrub woodland habitat.

Other routine measures, include the restriction of when operations can occur in the year, the provision of silt traps, the minimisation of machinery movement in the buffer zone, extraction route layout and use of brash and the design and location of temporary bridging over watercourses within

the operations site, Furthermore, to address the risk of oil spillages from forest machinery, a pollution control plan is included in the Activity Pack and a pollution control kit is on site for all high impact operations.

Forest operations are actively managed and monitored. On the most sensitive of sites, daily visual monitoring is conducted of all watercourse exiting the operation's site and records kept. On a selection of these sites, short-term water sampling of 'high impact' forest operations described in Section 2.9 is carried out. In addition, a network of long term fixed sampling sites on selected rivers has been established in each BAU. The purpose of this sampling is to determine the cumulative impact of forests and associated forest practices have on water quality. Either water sampling and/or aquatic surveys are conducted on a periodic basis throughout the year.

Finally, the BAU when planning forest operations consults with regulatory, statutory and interested stakeholders on the topic of water, including the National Parks and Wildlife Service, the Inland Fisheries Ireland and Co. Councils.

Details of any further relevant work completed or being carried out within the BAU will be included in the final plans.

# 4.3 Reducing Use of Chemicals

## Pesticides

Coillte uses an integrated pest management approach; a core principle of Coillte's Environmental Management System and both the FSC and PEFC certification schemes. As such, Coillte is committed to reducing its pesticide usage and, where possible, to using non-pesticide methods to control pests and weeds. Pesticides are applied only when absolutely necessary due to environmental considerations and cost. The decision to apply a pesticide is based on a site assessment, and only taken where non pesticide control options are unlikely to give sufficient protection at a reasonable cost. When pesticides are required, only those approved for use in forestry by the Pesticide Registration & Control Division (PRCD) of the Department of Agriculture, Fisheries and Food (the regulatory body for pesticide use in this country) and FSC listing of Hazardous Chemicals are used. All spraying is targeted, using hand operated sprayers only.

Where pesticides are required, their storage, usage and disposal all comply with national pesticide legislation, EMS, FSC and PEFC guidelines and Health and Safety guidelines.

In 2021, as part of our Chemical Use Policy all necessary ESRA's were produced, copies of which can be made available if requested to info@coillte.ie.

#### Fertilisers

Application of fertilisers to areas to be restocked is only carried out where site fertility is low. Where tree crops develop nutrient problems in later years, foliar analysis is undertaken to determine the quantities of fertiliser to be applied. Where required, aerial fertilisation is carried out on thicket stage crops. Approval from the Forest Service is required for aerial fertilisation. This requires the submission of detailed plans and consultation and agreement from the County Council, Fisheries Board and NPWS. Adherence to the Forest Service Guideline on aerial fertilisation is mandatory. A forest crop is described as 'in check' when tree growth is negligible or has ceased altogether. This usually occurs before canopy closure on nutrient poor sites, when the forest is still incapable of recycling the limited amount of available nutrients within the crop.

## 4.4 Sharing our plans and consultation

Coillte's policy is to consult widely with stakeholders in formulating its management plans, policies and objectives. Examples of how Coillte consults with its stakeholders are outlined below:

• consultation on our BAU felling plans takes place on a formal basis with the Forest Service, Fisheries Boards, National Parks and Wildlife Service and County Councils within the BAU;

- Coillte consults at national level in relation to its forests, at BAU level on its Forest Five Year plans and at forest operational level in advance of all high impact operations. The Forest Five Year plans are currently reviewed on a five year cycle;
- Each BAU hosts consultation meetings with stakeholders annually as part of Coillte's continuing consultation and engagement. This allows Coillte to discuss issues of common interest with stakeholders.
- a comprehensive stakeholder list is held in each of the BAUs. This includes names of local community groups, statutory organisations, non-governmental organisations, farm partners, contractors, customers, and many other stakeholders. Coillte carries out an annual update of our stakeholder list to ensure our records are as accurate as possible;
- Coillte welcome any member of the community and stakeholders in general to view our website www.coillte.ie to find out more about what we do. Coillte also encourage stakeholders to make contact with us so that we can answer queries, consider views and respond to any issues raised. Those who wish to be added to our stakeholder register can do so by completing and submitting the contact form on our website.

## Coillte's stakeholder engagement process on our Five Year Forest Plans

It is Coillte's policy to engage widely with stakeholders in formulating its management plans. The Five Year Forest Plans set out a vision for the forests in each business area unit, and also, how Coillte policies and objectives will be implemented at Business Area Unit level during the period of the plan.

The purpose of Coillte's forest plans is to set out plans for forest management activities that take place in each of our BAU's. In compiling these plans Coillte applies principles of environmental impact assessment and risk management on potential interactions between forest activities and receptors such as water and soils, biodiversity, archaeology & cultural heritage, landscape, people and material assets.

Some of the topics covered in our forest plans include the following: commercial planning, timber harvesting, timber sales, community facilities and benefits, environmental enhancement measures etc. During the consultation process on these forest plans, Coillte actively engages with stakeholders, in the following ways:

- national newspaper adverts
- regional newspaper adverts
- consultation via Coillte's website
- emails or letters to our listed stakeholders
- BAU annual consultation meetings
- forest office meetings (by appointment) which allow further feedback

The stakeholder engagement process is carried out in two stages (scoping and draft plan stage) to take input from the public in relation to its forest plans. A map is produced as part of the consultation process, which reflects the areas targeted for clearfelling. This map forms the basis of public consultation and if concerns are raised about particular areas they are addressed at this time. Coillte endeavour to take on board inputs during this engagement process, while also balancing diverse opinions and contributions from the public in relation to these plans.

Stakeholders should note that Coillte on occasion have to make adjustments or amendments to our felling plans for reasons such as silvicultural, landscape design, restructuring, market conditions, forest disease and windblow. Any changes are consulted on in line with Coillte's consultation procedures.

#### Incorporation of results of stakeholder engagement in this BAU

Following Coillte public consultation processes, submissions received are acknowledged, logged on our Stakeholder Call Log and assigned to the relevant BAU or business area for consideration, response and possible incorporation into our plans.

Details of incorporated changes and responses issued by Coillte to stakeholder submissions during Phases 1 and 2 of public consultation received for this Five Year Forest Plan will be published in the final version of our plans which are due to be completed later in 2021.

# 4.5 Monitoring and Evaluation

Coillte continues to monitor the achievement of its objectives and targets using the proforma set out in Appendix IV. The results of this monitoring will be available at the end of the plan period and published on the Coillte website when our final plans are completed.

BAU	Type of Monument	No. In BAU	SMRS Number *
B2	Architectural fragment	1	GA114-180
B2	Barrow - ring-barrow	2	CL023-036, GA033-010
B2	Barrow – unclassified	1	CL029-011
B2	Boundary mound	8	GA072-012, GA085-002, GA085-026002-, GA085- 026003-, GA085-026004-, GA085-041, GA124-009 -, GA124-010
B2	Building	1	GA027-010
B2	Bullaun stone	2	GA040-013005-, GA040-013006-
B2	Burial	4	GA040-002, GA098-142001-, GA098-142002-, MA120-076001-
B2	Burial mound	1	GA097-021
B2	Cairn - burial cairn	1	MA120-078001-
B2	Cairn - unclassified	3	GA039-010, GA067-025, GA067-030
B2	Castle - tower house	1	CL035-085
B2	Castle - unclassified	2	CL024-014, MA120-033001-
B2	Causeway	1	GA126-068
B2	Cave	1	MA120-076
B2	Children's burial ground	5	GA032-010, GA039-016001-, GA045-001, GA115- 007, GA126-028
B2	Church	3	GA040-013001-, GA040-013004-, GA095-060
B2	Cist	3	CL020-017, CL044-066, MA120-078002-
B2	Country house	3	GA033-006, GA046-068, GA126-052
B2	Cross	1	GA040-023
B2	Cross-inscribed pillar	2	GA040-013002-, GA040-013010-
B2	Cross-inscribed stone	3	GA040-020, GA040-021, GA040-022
B2	Cross-slab	2	GA040-013008-, GA040-013009-
B2	Designed landscape - folly	3	GA027-003, GA027-006, GA086-249
B2	Designed landscape - tree-ring	7	GA017-053, GA027-023, GA068-069, GA096- 136, GA126-053, GA126-054, GA126-055
B2	Designed landscape feature	1	GA095-063
B2	Earthwork	3	CL029-010, CL037-020001-, CL047-011
B2	Ecclesiastical enclosure	1	GA095-060001-
B2	Ecclesiastical site	1	MA120-008
Β2	Enclosure	30	CL008-094, CL025-089, CL035-102, CL037- 020002-, CL040-010, CL042-168, CL043-110, CL044-002, CL045-003, CL045-004, CL045- 009, CL048-010, CL060-007, GA023-029001-, GA023-030001-, GA060-052, GA067-021, GA072- 069, GA073-070, GA073-157, GA086-244, GA086-248, GA095-067, GA097-025, GA114- 007, GA114-141, GA115-009, GA126-070, GA129-006, MA120-035
B2	Field boundary	1	GA023-039

B2	Fish-pond	2	GA033-012, GA086-242
B2	Fulacht fia	1	CL016-150
B2	Graveyard	1	GA040-013003-
B2	Hilltop enclosure	1	CL019-030
B2	House - 18th/19th century	3	GA040-018, GA129-022, GA131-022
B2	House - indeterminate date	3	GA097-063002-, GA097-063003-, GA126-083
B2	Hut site	3	CL025-147002-, CL025-151002-, CL025-153008-
B2	Icehouse	1	GA071-066
B2	Kiln - corn-drying	1	GA131-016
B2	Kiln - lime	4	GA040-015, GA040-016, GA067-027, GA073- 158
B2	Mass-rock	2	CL036-044, GA086-203
B2	Megalithic tomb - court tomb	3	GA005-050, GA027-039, GA036-006
B2	Megalithic tomb - wedge tomb	4	CL036-038, CL037-001, CL044-068, MA120- 079
B2	Mine - copper	6	GA039-001, GA039-002, GA039-003, GA039- 008, GA039-011, GA039-013
B2	Monumental structure	2	GA095-070, GA124-006
B2	Mound	1	GA097-024
B2	Quarry	19	CL042-121, GA033-003, GA033-004, GA033- 007, GA033-008, GA086-134, GA098-033, GA107-142, GA115-020, GA116-044, GA126- 058, GA126-061, GA126-063, GA131-002, GA131-009, GA131-017, GA131-018, GA131- 019, GA131-021
B2	Redundant record	33	CL004-018, CL004-075, CL008-091, CL012- 001, CL016-081, CL037-018, CL042-126, GA027-002, GA027-021, GA027-022, GA027- 026, GA033-018, GA033-046, GA068-053, GA071-061, GA073-159, GA074-096, GA086- 058, GA086-120, GA086-121, GA086-159, GA086-218, GA097-022, GA097-023, GA097- 057, GA107-063, GA114-114, GA126-023, GA126-064, GA126-066, GA131-001, GA131- 004, GA132-001
B2	Ringfort - cashel	18	CL017-163, CL025-145, CL025-147001-, CL025- 148, CL025-149, CL025-150, CL025-151001-, CL025-152, CL025-153002-, CL025-153003-, CL026- 034, CL026-039, CL034-117, CL035-091, CL035-099, GA068-026, GA097-063, MA120- 033003-
B2	Ringfort - rath	16	CL016-079, CL016-080, CL032-033, CL033- 090, CL049-001, CL067-028, GA027-004, GA027-030, GA033-001, GA033-005, GA033- 009, GA045-017, GA086-247, GA087-196, GA126-082, MA120-034

B2	Ringfort - unclassified	15	CL052-063, GA019-037, GA061-052, GA073- 040, GA086-113, GA086-166, GA086-228, GA086-231, GA086-245, GA107-061, GA114- 101, GA114-102, GA115-050, GA116-043, GA125-117
B2	Ritual site - holy well	7	CL018-024, CL037-019, CL043-021, GA039- 016, GA040-014, GA046-061, GA131-010
B2	Road - road/trackway	1	GA040-013012-
B2	Souterrain	6	GA027-030001-, GA045-017001-, GA086-166001-, GA086-231001-, GA097-063001-, MA120-033002-
B2	Standing stone	3	CL021-021, GA023-029, GA116-090
B2	Standing stone - pair	1	GA023-030
B2	Tomb - unclassified	1	GA040-013011-
B2	Well	1	GA131-011
B2	Windmill	1	GA071-055

\* The SMRS numbers listed in the above table can be used to view and search for these monuments using The National Monuments Service Mapviewer available at www.archaeology.ie. When the number of monument types exceeds 10 only the first 10 SMRS numbers are listed.

# Appendix II - Habitats and Species in Mid West BAU

Main Properties		Habitat Quality		Manage Strategy			Issues to be	Addressed
Raised Bog (PB1)	)							
Lough Lurgeen. Camdeery. New Forest. Kilsallagh. Lisnageeragh. Poolnagoona.		Excellent		Monitor s	ites.		Control natura	l regeneration.
Aughrim. Ballygar . Monivea. New Forest . Derrinlough(Ballinp Keeloges (Ballyhare		Excellent		Monitor s	ites.		Rhododendron drainage manag	
Blanket bog (PB2	2)	L						
Finnaun South	exter intac lies w	erty contains an nsive area of largely t blanket bog which vithin a Special Area nservation	co un arc In of es ad str	tain the ndition planted eas. crease the open pecially in jacent eams ces.	of bog e area bog,	of anc rep Allc	selected areas conifer forest do not lant. w blanket bog eneration.	The costs of habitat restoration.
Emlaghdauroe	to bla	erty reverting back anket bog following ration project.		storation mpleted.	work	ove site con nat reg lode	vent the ergrazing of the e by sheep and trol ural eneration of gepole pine ere necessary.	Fire risk.
Exposed calcareo	us roo	ck (ER2)						
Ballykine	Priori Habit Lime deter EU the	ubstantial area of ty Woodland at associated with stone pavement as mined under the Habitats Directive Annex II . The ty is good.		ea stored.	now	and req to ext of t hab Rer nat inva Pre Ens	aring of scrub I woodland y be uired in order retain the ent and quality	The cost of removing scrub and regenerated conifers into the future. Maintenance of public access. Control of laurel.

### Habitats and Species in the Mid West BAU

Alkaline fen (PF1)								
Portumna	Good	Maintain existing fen	High deer population					
Turlough (FL6)	Turlough (FL6)							
Portumna	High	Remove non-native species	Seek funding.					
Dry calcareous heath	(HH2)							
Castletaylor	Good	Retain existing semi natural habits and expand through removal of conifers.	Cost of works.					
Narrow Leaved Helle	oorine							
Rosturra	Recorded at a number of locations throughout this old woodland site.	Protect known locations to plant population.	Keep locations confidential.					

#### **Protected or Rare Species**

Main Properties	Habitat Quality	Management Strategy	Issues to be Addressed
Dogs Mercury (merc	urialis perenni	s) R	
Woodlawn	Fair	Identify and protect Habitat. Retain shade <b>or</b> hedge rows.	Poisonous to life stock.
Birds nest orchid (Ne	ottia nidus-avi	is)	
Ballindereen. Clonbrock.	Fair	Identify and protect habitat.	Retain habitat.
Bats			
Ballykelly Rylane O'Brien's Castle Moyriesk Ballykine	Good	Protect known roosts and maintain suitable foraging habitat.	Continue to Liaise with NPWS. Carry out Habitat assessment when harvest units are within 2.5km of a roost
Hen Harrier ( Circus cy	/aneus)		
Slieve Aughty mountains.	Good	Maintain suitable foraging and nesting habitats	Trespass, fires and loss of habitat.
Water Rail (Rallus aqu	aticus)		
Doon	Good	Retain Habitat	Control deer
Merlin Falco columbari	ius		
Slieve Aughty mountains	Good	Continue to adhere to merlin conditions as per felling licences.	Loss of habitat,trepass,fires.
Hairy Wood Ant Formi	ca lugubris		
Woodford forest	Very good	Identify and protect	Loss of habitat.

		nests and habitat				
Otter (Lutra lutra	)					
Dunammon, Cooley	r, Good	Protect riparian		Follow all relevant guidelines		
Adrergoole North, Red Squirrel (Sciu	urus vulgaris)	Zones.		in this area.		
Portumna Demesne Aghrane		Restricted times for harvesting operations.	-		Grey Squirrel.	
Badger (Meles me	eles)					
Portumna Demesne Ballindereen Moniea		Put measures in place to protect Badger sets. Follow guidelines	place to protect Badger sets.		Keep locations confidential.	
Pine martin (Mar	tes martes)					
Portumna Demesne Clonbrock		Enhance semi- natural woodland	d.	Keep locations	confidential.	
Frog (Rala tempo				Retain Habitat		
New Forest Cloonivihony Mountbellew Demes Clonbrock Portumna Demesne		drainage and allo	drainage and allow development of wet			
the Conservation of	mussel (Margaritife Nature and Natural R Id in the immediate fu	Resources (IUCN) as `	facing	g an extremely	high risk of	
Derradda	Important populations of the species occur downstream of this property.		Rem and ripar time agre vario	ove conifers establish rian scrub over e with the ement of ous regulatory es.	Agreement of National Parks and Wildlife Service and fisheries board. The cost of riparian restoration. Getting approval to carry out works.	
Kylemore	Important populations of the species occur downstream of this property.	Prevent enrichment of river waters by improving the ecological quality of riparian habitats.	and ripai time agre	ove conifers establish rian scrub over with the ement of ous regulatory es.	Agreement of National Parks and Wildlife Service and fisheries board. The cost of riparian restoration. Rhododendron and fire risk.	

Native and Mixed Wood Main Properties	Habitat Quality	Management Strategy	Issues to be Addressed
Oak-birch-holly Wo	odland (WN1)		
Derrygill, Kylebrack.	Good	Habitat restoration & protection.	Control of invasive species, deer.
Oak-ash-hazel Woo	dland (WN2)		
Cloonkeenleanode	Good	Protect and enhance esker woodland. Habitat Restoration.	Control of Laurel, Beech and Sycamore.
Castlefrench	Good	Habitat Restoration Replant with native Broadleaves	Protect from trespass.
Portumna Demesne	Good to Very Good	Habitat Restoration/ retention and trial CCF project with underplanting.	High deer population.
Ballygriffy	Good	Habitat restoration.	Control trespass.
Ballyeighter	Good	Remove conifers.	Control trespass.
Ballinderreen	Good	Habitat Restoration	Control of Beech and Sycamore
Yew Woodland (WN	13)		
Castletaylor Attaslany	Good	Habitat Restoration / Retention	Control of natural regeneration of none native species.
Wet Pedunculate Oa	ak-Ash Woodland (	WN4)	
New Forest	Good		Control of regeneration of non- species.
Cloonlyon	Good	Habitat Retention	Control of none native regeneration. Control of Deer stock grazing.
Rosturra,	Very Good	Habitat Retention	Control of none native regeneration Deer.
Wet Willow – Alder ·	-Ash Woodland (WN	16)	
Cloonbrock	Good	Restore Habitat	Control of Rhododendron, Laurel Gorse
Lough Cutra	Good	Restore & retain Habitat	Deer.
Mixed broadleaved	Woodland (WD1)		
Dundsandle	Good	Retain Habitat	Control of non-native regeneration.
Ballygriffy	Good	Retain and enhance habitat.	Control trespass.

Mixed broadleave	d/conifer Woo	odland (V	ND2).			
Clonbrock	Good		Retain Habitat		Control of Rh Cherry Laure	nododendron and el.
Portumna Demesne	Good		Retore Habitat		Control of non- native broadleaves.	
Castletaylor	Good		Restore Habitat Gradually remove conifers Allow and encourage natural regeneration		Control of no broadleaves.	
Dundsandle	Good		Retain Habitat		Control of non-native regeneration.	
Oak-birch-holly wood	land (WN1) Listed	d in EU Hab	itats Directive, Anr	nex II		
Ballinahinch	A number of sm woodland areas occur along lake margins. The quality of th habitat is genera good.	odland areas of oak- birch-ho ur along lake woodland. rgins. quality of the itat is generally		of co plant allow reger birch scrub will d matu dolly	ation and	Woodland regeneration at this site may require extensive fencing which is costly.
Mixed broad-leaved/	conifer woodland	(WD2)				
Clonbur woods (Ballykine)	Clonbur Woods large, species-rio woodland site associated with limestone paver	ch old wo	e restoration ork completed.	for na reger conife remo neces Main acces enha	atural neration of ers and we where	Ensuring future funding to help maintain the ongoing works required.

### Species

In terms of species, notable species identified in the BAUs forests are listed below

# Appendix III – Recreation Facilities in the BAU

Name	Nature of facility	Proposed work
Portumna Forest Park	Forest park	Maintain/Develop
Monivea	Looped walks/Path	Maintain/Develop
Carrowbane	Looped walk	Maintain/Develop
Woodlawn	Forest roads	Maintain/Develop
Mountbellew	Looped walks/Path	Maintain/Develop
Aghrane	Looped walks/Path	Maintain/Develop
Derroura MBT	Mountain Bike Trail	Maintain/Develop
Kilcornan	Forest Walks	Maintain/Develop
Dunsandle	Looped Walks	Maintain/Develop
Cratloe Woods	Recreation Area	Maintain/Develop
Gragans Woods	Forest Walks	Maintain
Cahermurphy	Forest Walks	Maintain/Develop
Kilrush	Forest Walks	Maintain/Develop
Ballycuggaran	Forest Walks	Maintain/Develop
Cong/Clonbur	Forest Walks	Maintain/Develop
Newvillage	Forest Walks	Maintain/Develop
Lackavrea (Maam Cross)	Forest Walks	Maintain/Develop
Inchagoill Island	Forest Walks	Maintain/Develop

Fconomie	Parameters	
No.	Parameter	Measure
Establishn		Measure
1	Afforestation	area established (hectares)
2	Afforestation - Farm Partnerships	area established (hectares)
3	Restocking	area restocked (hectares)
4	Establishment Area Aerially Fertilised	hectares
5	Later Manuring Area Aerially Fertilised,	
		hectares
6	Total kg/ha aerial fertiliser	
Harvesting	Clearfelled area	hastaras
7		hectares
8	Clearfell areas greater than 20ha in Upload areas.	no. of Sales Proposals
9	Clearfell areas greater than 5ha in Lowland areas.	no. of Sales Proposals
10	Thinning area	harvest area ( hectares)
Silvicultur	al Systems	·
11	Alternative to Clearfell sites	number of LISS sites
12	Alternative to Clearfell area	area of LISS sites (hectares)
Forest Des	sign	
13	Forest Design Plans required	area of BAU where plan needed (hectares)
14	Forest Design Plans developed:	number of plans
15	Forest Design Plans: blocks restructured	number
Species Co	omposition	
16	Primary species	% area of BAU
17	Secondary species	% area of BAU
18	Broadleaves	% area of BAU
19	Open Space	% area of BAU
Chemicals		
20	Chemical usage	Kgs active ingredient/ha
Land Tran	6	
21	Area sold by BAU	hectares
22	Area acquired by BAU	hectares
	ental Parameters	
No.	Parameter	Measure
Biodiversi		
23	Biodiversity area identified	% area of BAU
24	Biodiversity sites identified	number
25	Biodiversity management plans completed	number
26	Biodiversity features recorded	number
27	Long term retentions,	% area of BAU
28	Deadwood: Standing.	stems/ha in BAU
29	Deadwood: Stanting.	stems/ha in BAU
30	Deadwood: Volume	total (m <sup>3</sup> ) in BAU
Water Mo		
31	Site Preparation,	no. of operations monitored
21	אני דופאמומנוטוו,	

# Appendix IV – Monitoring

32	Aerial Fertilisation - Establishment	no. of operations monitored							
33	Manual & mechanical fertilisation - Establishment,	no. of operations monitored							
34	Aerial Fertilisation - later manuring	no. of operations monitored							
35	Manual & mechanical-later manuring,	no. of operations monitored							
36	Harvesting	no. of operations monitored							
37	Roading	no. of operations monitored							
Forest He	alth								
38	BAU Forest Health Survey results	any damage recorded [y/n]							
39	BAU Forest Health Survey:	any action required to be taken [y/n]							
Abiotic Da	amage								
40	Fires – stocked area damaged	hectares							
41	Fire break production	meters							
42	Windthrow area	hectares							
Deer Culls	5	·							
43	Current deer cull return figures	number culled							
Social Par	ameters								
No.	Parameter	Measure							
Cultural H	leritage								
44	Protected archaeological monuments identified	number							
45	Local features/folk heritage recorded on GIS	number							
Recreatio	n								
46	Paintball	number licences issued							
47	Car rallying	number licences issued							
48	Pony trekking	number licences issued							
49	Orienteering	number licences issued							
50	Community walks/projects	number licences issued							
51	Fishing	Number licences issued							
52	Hunting	number licences issued							
53	Other	number licences issued							
54	Visitors to forest parks in BAU	Number estimated							
Complain	ts								
55	Complaints received	number registered							
56	Complaints addressed	number signed off							
Communi	ity								
57	Community partnerships	number							
Health an	d Safety								
58	Notifyable accidents	number							

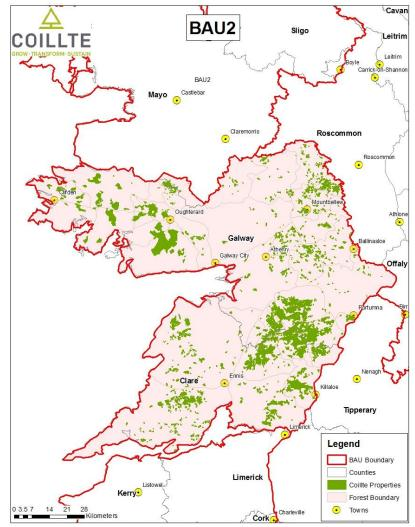
#### **Forest Gross** Clearfell Volume m<sup>3</sup> Thinning Volume m<sup>3</sup> **Clearfell Area (ha)** Forest Area (ha) 2021 2023 2021 2022 2023 2025 2021 23,097 25,029 46,646 34,539 9.037 1.310 497 2,563 338 105 74 18 CE01 - Burren 3.546 566 58 50 45,865 40,831 48,194 63,360 38,001 5,711 7,195 8,566 6,177 102 84 109 115 93 CE02 - Maghera 4,996 5,869 5,069 43,327 35,684 72,669 46,010 47,428 4,883 5,314 6,508 5,253 3,170 96 74 163 90 101 CE03 - Lough Atorick 8,377 20,196 10,709 11,787 8,816 399 863 3,271 3,787 1,934 42 23 21 18 CE04 - Cregg Wood 1,603 16 55 39 25 3,290 31,216 24,968 27,556 23,618 18,271 1,269 1,123 1,753 1,634 1,348 73 52 CE05 - Scarriff 74 31 23 2,681 40,669 36,214 42,876 12,791 10,716 940 1,229 1,994 3,224 1,709 79 102 CE06 - Violet Hill 66 49 30,882 32,338 44,612 25,092 28,198 689 1,064 783 1,383 1,460 67 102 59 4,474 CE07 - Doolough 0 227 314 123 0 5,390 803 682 0 559 451 0 1 0 13 1 GY01 - Castlegrove 789 1,054 1,820 5,408 1,365 1,782 0 0 2 0 4 21 GY02 - Clonberne 0 0 577 31 7 18 859 1,917 8,208 3,495 489 7,065 1,683 1.862 1,025 446 957 4 1 23 GY03 - Glinsk 14,661 4,686 4,100 6,599 9,879 4,310 2,954 2,703 377 2,152 31 8 10 22 24 1,483 GY04 - Aghrane 5 6 8 1,716 2,772 2,671 8,454 2,952 9,452 1,823 3,717 2,376 1,999 2,626 22 24 GY05 - Mountbellew 0 2 0 4 0 661 1,233 0 279 1,752 117 471 0 725 67 219 GY06 - Clonbrock 17 748 0 0 5,382 0 2,238 0 149 627 0 1 0 0 0 341 GY07 - Killure 0 0 438 5,263 0 0 1,328 5,049 142 391 453 111 429 9 4 10 GY08 - Killmor 0 0 0 2 440 0 0 1,048 1,579 0 0 0 0 0 0 4 GY09 - Portumna 34.466 48 75 4.892 39.905 19.126 35,293 25,232 4.088 3.832 5.968 5.024 6.983 85 72 51 GY10 - Woodford 7,767 19,203 41,109 47,279 48,345 56,815 14,009 11,615 20,260 11,509 23,893 42 86 105 106 123 GY11 - Derrvbrien 21,175 23,386 23,524 51,778 10,599 9,741 47 52 49 2,566 15,189 14,618 6,920 4,714 45 124 GY12 - Peterswell 0 0 798 0 291 0 0 0 0 0 0 2 0 0 GY13 - Lough Cultra 131 24 67 0 0 3,773 0 0 0 0 0 0 0 0 0 8 0 0 GY14 - Gort 7 879 975 5,390 2,586 613 13,376 282 721 480 717 511 2 11 1 32 GY15 - Kilcornan 2,255 6 0 4 12 2,598 0 1,976 3,422 6,906 1,945 5,390 811 3,240 24 GY16 - Woodlawn 1,491 3 0 0 8 8 924 1.638 0 0 2,514 2.816 1,370 472 338 141 1.615 GY17 - Clogh 241 2,989 773 618 953 0 794 0 0 509 0 6 2 1 1 0 GY18 - Monivea 292 2,971 0 0 0 0 232 309 0 0 348 5 0 0 0 0 GY19 - Ballyglooneen

## Appendix V – Forest Details

Coillte Mid West BAU Draft Strategic Plan

GY20 - Rosscahill	476	2,592	1,578	1,656	9,831	272	0	0	0	0	0	5	3	3	21	0
GY21 - Cloosh	6,052	16,925	7,636	14,370	16,327	19,845	1,811	1,156	561	2,096	541	41	20	36	41	48
GY22 - Derrada	971	0	0	0	0	652	0	0	0	0	57	0	0	0	0	1
GY23 - Bunnakill	623	0	0	0	0	0	0	0	0	0	0	0	0	0	0	0
GY24 - Oughterard	1,949	3,975	2,620	1,072	4,715	22,582	215	0	0	0	287	9	7	2	9	59
GY25 - Cong	935	1,901	2,926	2,642	6,027	2,927	179	360	84	0	125	4	6	5	9	5
GY26 - Coolan	46	0	0	0	466	0	0	0	0	0	0	0	0	0	1	0
GY27 - Derryclare	2,851	2,216	4,103	6,438	14,963	1,968	0	0	0	0	0	5	8	14	26	3
GY28 - Cappahoosh	1,704	0	1,062	2,912	442	9,180	0	0	0	0	0	0	2	6	1	24
GY29 - Ballinahinch	406	4,878	0	3,202	5,595	982	0	242	64	1,622	0	17	0	6	8	3
GY30 - Baunogues	1,660	5,105	2,985	367	0	612	0	0	0	0	0	9	7	1	0	2

## Appendix VI – BAU Map



Ordnance Survey Ireland Licence No EN0013720 ©Ordnance Survey Ireland and Government of Ireland