

WELCOME TO THE

BALLINASTOE MOUNTAIN

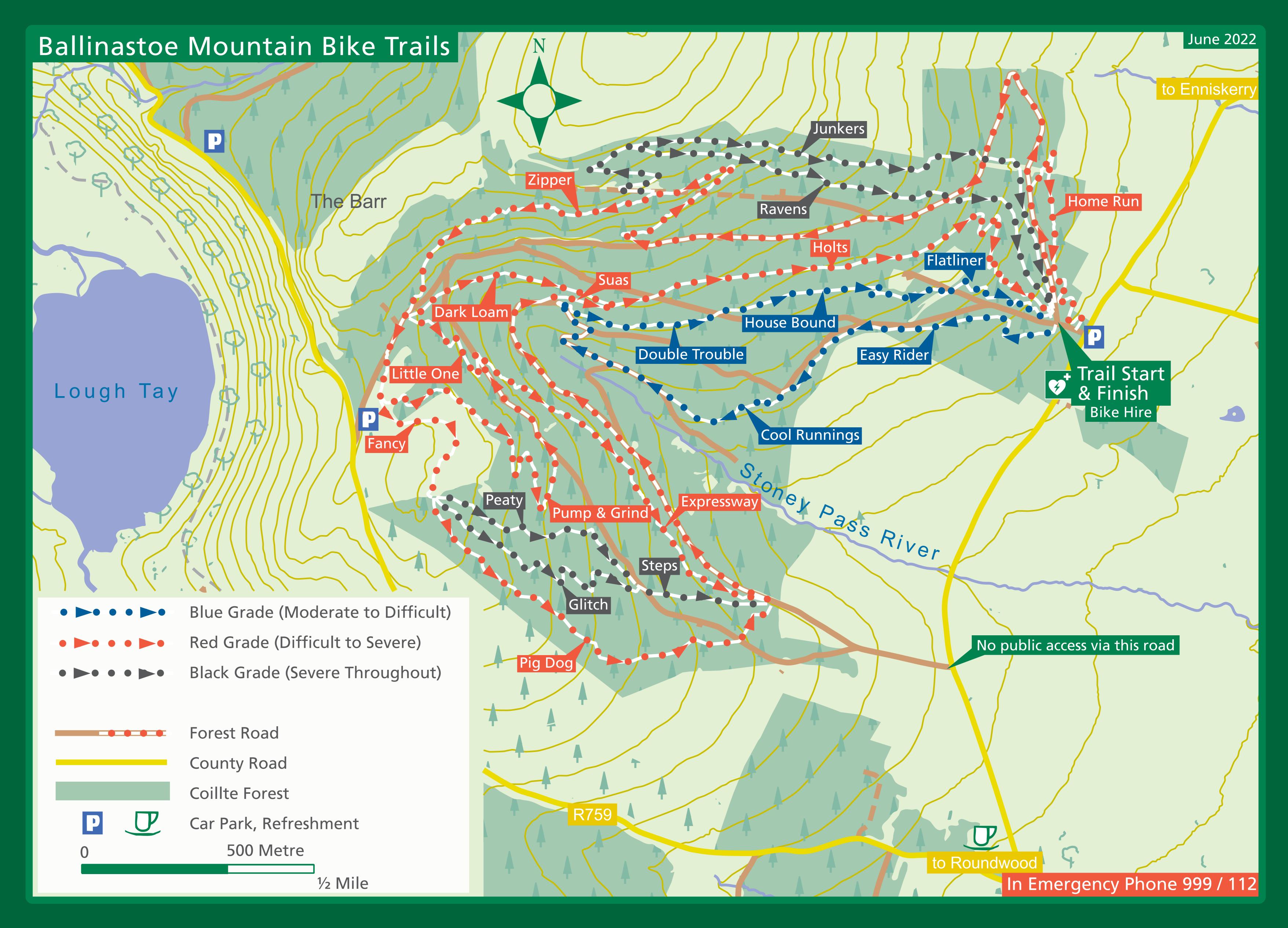
BIKE TRAILS

# IMPORTANT NOTICE

PLEASE TAKE 1 MINUTE TO READ THIS



Respect the environment and follow the leave no trace principles.





## WELCOME TO THE

# BALLINASTOE MOUNTAIN BIKETRAILS

Welcome to the Ballinastoe Mountain Bike Trails. This is a network of purpose-built singletrack trails and forest roads that are designated for use by mountain bikes on a waymarked circular route. There are three routes to choose from, one of which is blue grade, the other two are more challenging red and black grade options. The trails take riders through beautiful forest and open land with fantastic views over Lough Tay and the Irish Sea.

Forest road climbs lead you into tight twisty singletrack with lots of fast descents, ups and downs, tight turns and technical rocky bits, guaranteed to leave you smiling! The trails are waymarked in one direction, please follow the arrows.

The route uses multiple sections of forest roads and crosses many walking trails. You should expect to encounter vehicles and other forest users at any time.

In general, the trail is exposed on the upper slopes and can be very windy in poor weather. Please make sure your mountain bike is in good working order and that you have an appropriate level of fitness and skill level to undertake these trails. All riders should be appropriately dressed and wear a helmet at all times. Please ride with consideration for other forest users and control your speed.

#### **BLUE ROUTE**

This blue grade trail is graded moderate, with numerous difficult sections along the route. The trails vary from fast and flowing to tight and technical. Sometimes steep and narrow, with variable surfaces including rock, roots, mud, loose stones and gravel that may become slippery when wet. This trail is for proficient cyclists only.

#### Information

Route: Ballinastoe Blue

Trails: Easy Rider, Cool Runnings, Double Trouble, House Bound, Flat Liner, Home Run

Distance: 5km with 100 meters climbing

Time: 1 to 2 hours

Degree of Difficulty: Moderate to difficult

Trail Waymarking: Blue circle

#### **RED ROUTE**

This red grade route is difficult throughout with numerous severe sections along the route. The trails vary from fast and flowing to tight and technical. Frequently steep and narrow, with variable surfaces including rock, roots, mud, loose stones and gravel that may become slippery when wet. This trail is not for novice mountain bike riders.

#### Information

Route: Ballinastoe Red

Trails: Zipper, Pump & Grind, Fancy, Pig Dog, Little One, Expressway, Suas, Double Trouble, Dark Loam, Holts.

Distance: 30km with 750 meters climbing

Time: 2 to 4 hours

Degree of Difficulty: Difficult to severe

Trail Waymarking: Red circle

### **BLACK ROUTE**

This black grade route is severe throughout. The trails vary rapidly from fast and flowing to tight and technical. Prolonged steep and narrow sections are common, with drop offs and variable surfaces including rock, roots, mud, loose stones and gravel that may become slippery when wet. This trail should not be undertaken unless you are a highly experienced and highly competent mountain bike rider.

#### Information

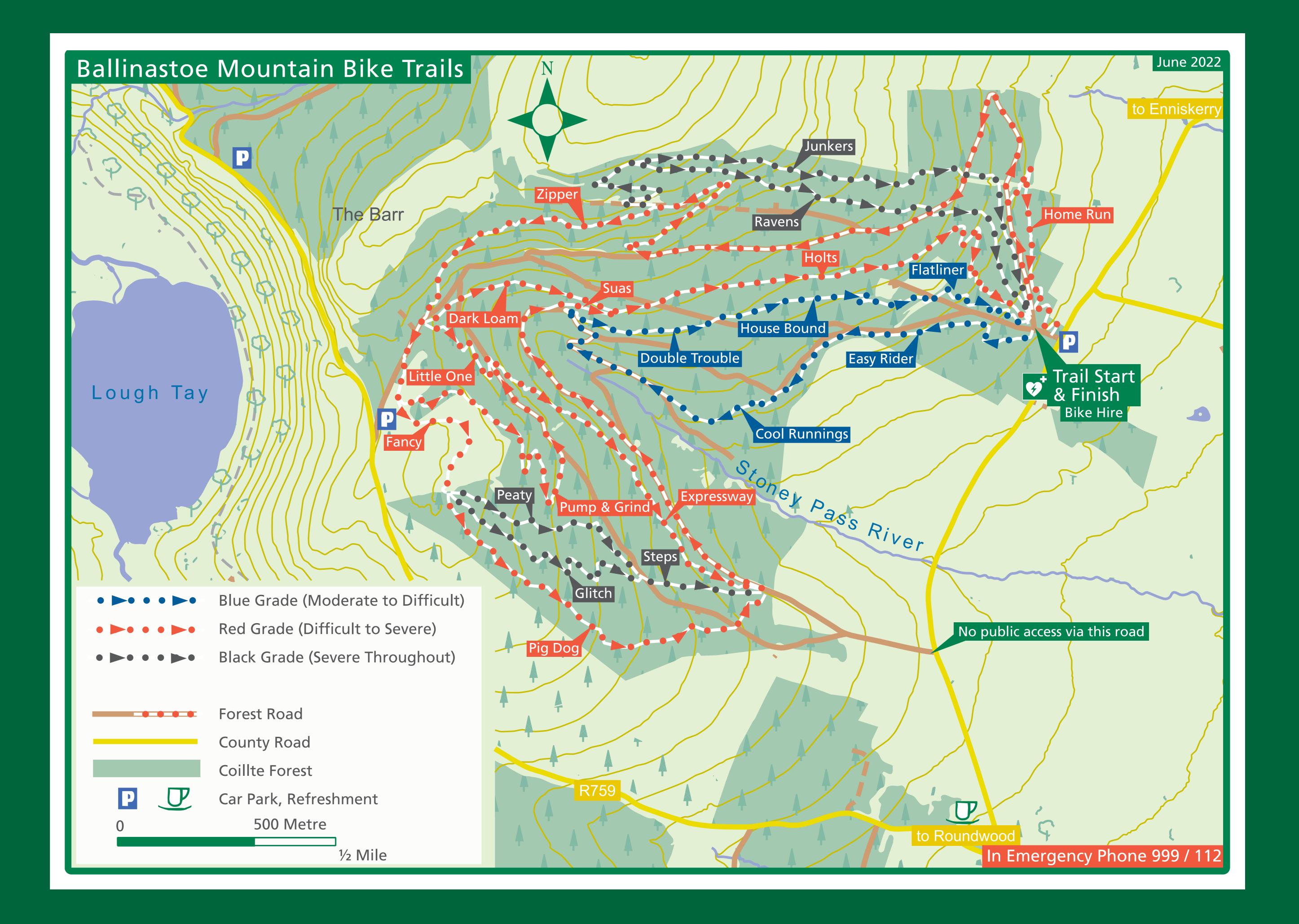
Route: Ballinastoe Black

Trails: Junkers, Ravens, Peaty, Glitch,

Distance: 16km with 500 meters climbing

Time: 2 to 3 hours

**Degree of Difficulty:** Severe throughout



















# WAYPOINT 1

# DECISION TIME: FOLLOW THE BLUE ROUTE STRAIGHT OR FOLLOW THE RED ROUTE LEFT

Welcome to the Ballinastoe Mountain Bike Trails. This is a network of purpose-built singletrack trails and forest roads that are designated for use by mountain bikes on a waymarked circular route. There are three routes to choose from, one of which is blue grade, the other two are more challenging red and black grade options. The trails take riders through beautiful forest and open land with fantastic views over Lough Tay and the Irish Sea.

Forest road climbs lead you into tight twisty singletrack with lots of fast descents, ups and downs, tight turns and technical rocky bits, guaranteed to leave you smiling! The trails are waymarked in one direction, please follow the arrows.

The route uses multiple sections of forest roads and crosses many walking trails. You should expect to encounter vehicles and other forest users at any time.

In general, the trail is exposed on the upper slopes and can be very windy in poor weather. Please make sure your mountain bike is in good working order and that you have an appropriate level of fitness and skill level to undertake these trails. All riders should be appropriately dressed and wear a helmet at all times. Please ride with consideration for other forest users and control your speed.

## **BLUE ROUTE**

This blue grade trail is graded moderate, with numerous difficult sections along the route. The trails vary from fast and flowing to tight and technical. Sometimes steep and narrow, with variable surfaces including rock, roots, mud, loose stones and gravel that may become slippery when wet. This trail is for proficient cyclists only.

#### Information

Route: Ballinastoe Blue

Trails: Easy Rider, Cool Runnings, Double Trouble, House Bound, Flat Liner, Home Run

Distance: 5km with 100 meters climbing

Time: 1 to 2 hours

Degree of Difficulty: Moderate to difficult

Trail Waymarking: Blue circle

## **RED ROUTE**

This red grade route is difficult throughout with numerous severe sections along the route. The trails vary from fast and flowing to tight and technical. Frequently steep and narrow, with variable surfaces including rock, roots, mud, loose stones and gravel that may become slippery when wet. This trail is not for novice mountain bike riders.

#### Information

Route: Ballinastoe Red

Trails: Zipper, Pump & Grind, Fancy, Pig Dog, Little One, Expressway, Suas, Double Trouble, Dark Loam, Holts.

Distance: 30km with 750 meters climbing

Time: 2 to 4 hours

Degree of Difficulty: Difficult to severe

Trail Waymarking: Red circle

### **BLACK ROUTE**

This black grade route is severe throughout. The trails vary rapidly from fast and flowing to tight and technical. Prolonged steep and narrow sections are common, with drop offs and variable surfaces including rock, roots, mud, loose stones and gravel that may become slippery when wet. This trail should not be undertaken unless you are a highly experienced and highly competent mountain bike rider.

#### Information

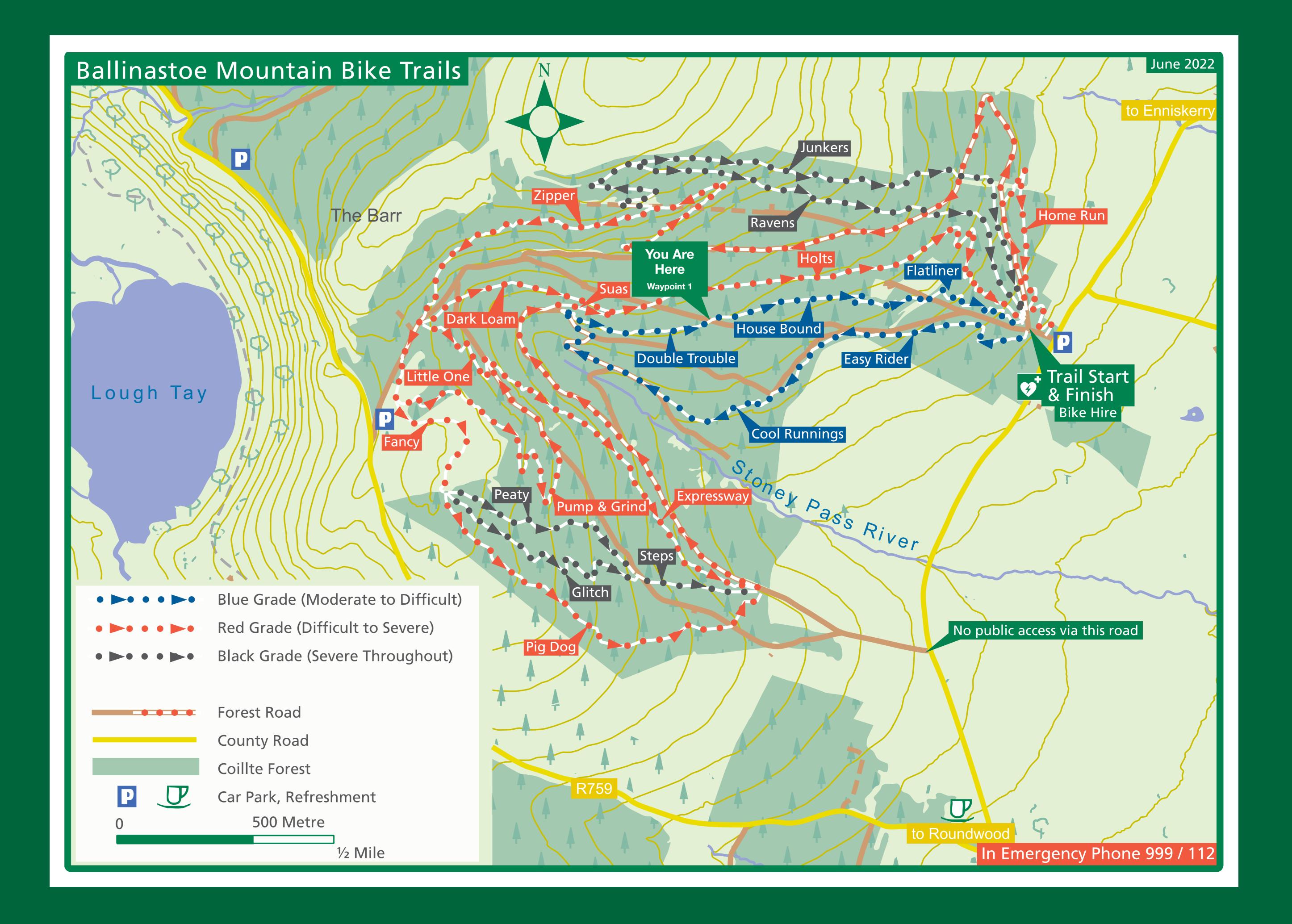
Route: Ballinastoe Black

Trails: Junkers, Ravens, Peaty, Glitch,

Distance: 16km with 500 meters climbing

Time: 2 to 3 hours

**Degree of Difficulty:** Severe throughout

















# WAYPOINT 2

# DECISION TIME: FOLLOW THE RED ROUTE LEFT OR TURN RIGHT FOR THE BLACK ROUTE

Welcome to the Ballinastoe Mountain Bike Trails. This is a network of purpose-built singletrack trails and forest roads that are designated for use by mountain bikes on a waymarked circular route. There are three routes to choose from, one of which is blue grade, the other two are more challenging red and black grade options. The trails take riders through beautiful forest and open land with fantastic views over Lough Tay and the Irish Sea.

Forest road climbs lead you into tight twisty singletrack with lots of fast descents, ups and downs, tight turns and technical rocky bits, guaranteed to leave you smiling! The trails are waymarked in one direction, please follow the arrows.

The route uses multiple sections of forest roads and crosses many walking trails. You should expect to encounter vehicles and other forest users at any time.

In general, the trail is exposed on the upper slopes and can be very windy in poor weather. Please make sure your mountain bike is in good working order and that you have an appropriate level of fitness and skill level to undertake these trails. All riders should be appropriately dressed and wear a helmet at all times. Please ride with consideration for other forest users and control your speed.

#### **BLUE ROUTE**

This blue grade trail is graded moderate, with numerous difficult sections along the route. The trails vary from fast and flowing to tight and technical. Sometimes steep and narrow, with variable surfaces including rock, roots, mud, loose stones and gravel that may become slippery when wet. This trail is for proficient cyclists only.

#### Information

Route: Ballinastoe Blue

Trails: Easy Rider, Cool Runnings, Double Trouble, House Bound, Flat Liner, Home Run

Distance: 5km with 100 meters climbing

Time: 1 to 2 hours

Degree of Difficulty: Moderate to difficult

Trail Waymarking: Blue circle

#### **RED ROUTE**

This red grade route is difficult throughout with numerous severe sections along the route. The trails vary from fast and flowing to tight and technical. Frequently steep and narrow, with variable surfaces including rock, roots, mud, loose stones and gravel that may become slippery when wet. This trail is not for novice mountain bike riders.

#### Information

Route: Ballinastoe Red

Trails: Zipper, Pump & Grind, Fancy, Pig Dog, Little One, Expressway, Suas, Double Trouble, Dark Loam, Holts.

Distance: 30km with 750 meters climbing

Time: 2 to 4 hours

Degree of Difficulty: Difficult to severe

Trail Waymarking: Red circle

### **BLACK ROUTE**

This black grade route is severe throughout. The trails vary rapidly from fast and flowing to tight and technical. Prolonged steep and narrow sections are common, with drop offs and variable surfaces including rock, roots, mud, loose stones and gravel that may become slippery when wet. This trail should not be undertaken unless you are a highly experienced and highly competent mountain bike rider.

#### Information

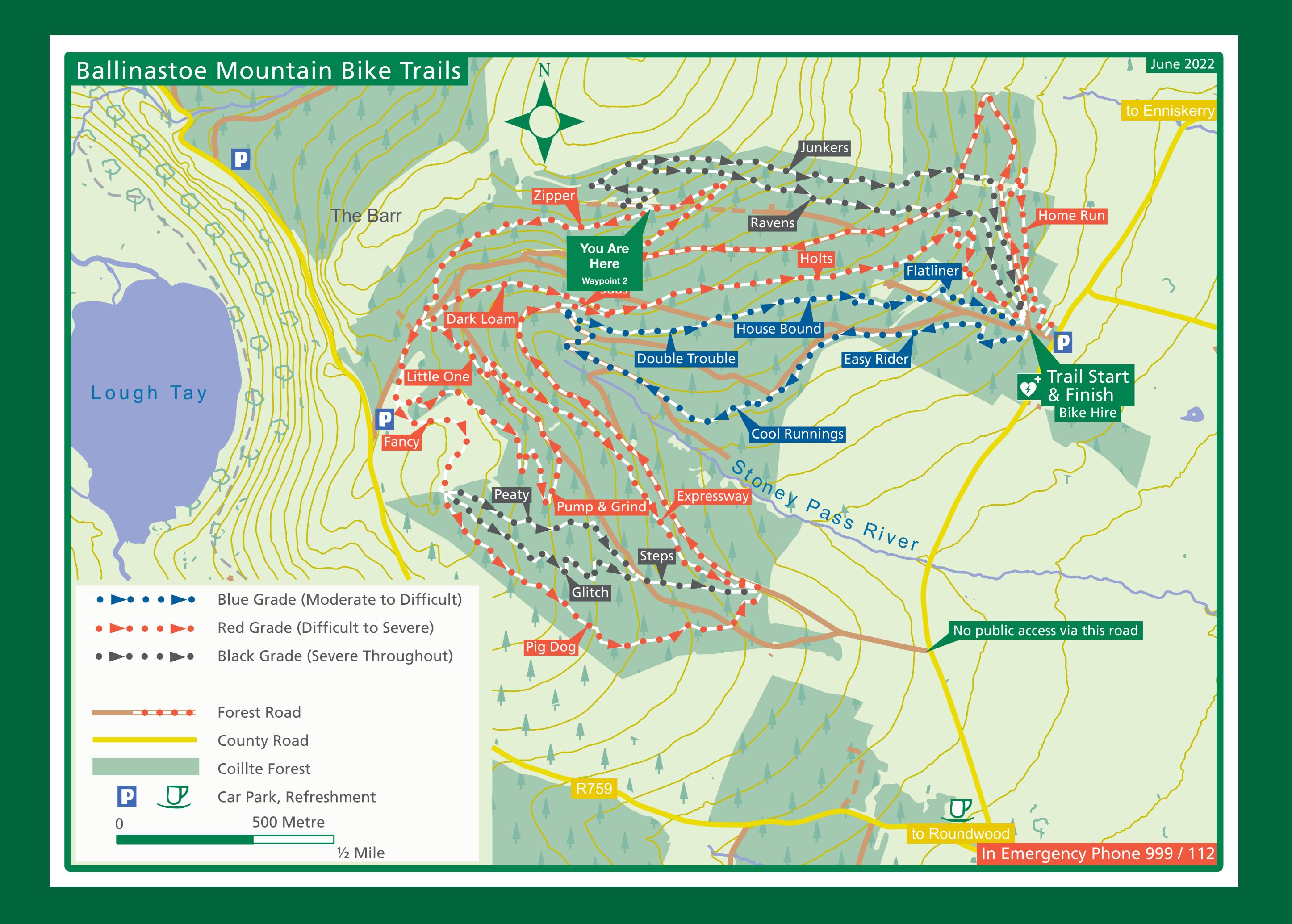
Route: Ballinastoe Black

Trails: Junkers, Ravens, Peaty, Glitch,

Distance: 16km with 500 meters climbing

Time: 2 to 3 hours

**Degree of Difficulty:** Severe throughout

















# WAYPOINT 3

DECISION TIME: TURN LEFT FOR THE SHORTEST WAY HOME, OR CONTINUE STRAIGHT FOR THE EXPRESSWAY TRAIL OR TURN RIGHT FOR THE FULL RED ROUTE

Welcome to the Ballinastoe Mountain Bike Trails. This is a network of purpose-built singletrack trails and forest roads that are designated for use by mountain bikes on a waymarked circular route. There are three routes to choose from, one of which is blue grade, the other two are more challenging red and black grade options. The trails take riders through beautiful forest and open land with fantastic views over Lough Tay and the Irish Sea.

Forest road climbs lead you into tight twisty singletrack with lots of fast descents, ups and downs, tight turns and technical rocky bits, guaranteed to leave you smiling! The trails are waymarked in one direction, please follow the arrows.

The route uses multiple sections of forest roads and crosses many walking trails. You should expect to encounter vehicles and other forest users at any time.

In general, the trail is exposed on the upper slopes and can be very windy in poor weather. Please make sure your mountain bike is in good working order and that you have an appropriate level of fitness and skill level to undertake these trails. All riders should be appropriately dressed and wear a helmet at all times. Please ride with consideration for other forest users and control your speed.

## **BLUE ROUTE**

This blue grade trail is graded moderate, with numerous difficult sections along the route. The trails vary from fast and flowing to tight and technical. Sometimes steep and narrow, with variable surfaces including rock, roots, mud, loose stones and gravel that may become slippery when wet. This trail is for proficient cyclists only.

#### Information

Route: Ballinastoe Blue

Trails: Easy Rider, Cool Runnings, Double Trouble, House Bound, Flat Liner, Home Run

Distance: 5km with 100 meters climbing

Time: 1 to 2 hours

Degree of Difficulty: Moderate to difficult

Trail Waymarking: Blue circle

#### **RED ROUTE**

This red grade route is difficult throughout with numerous severe sections along the route. The trails vary from fast and flowing to tight and technical. Frequently steep and narrow, with variable surfaces including rock, roots, mud, loose stones and gravel that may become slippery when wet. This trail is not for novice mountain bike riders.

#### Information

Route: Ballinastoe Red

Trails: Zipper, Pump & Grind, Fancy, Pig Dog, Little One, Expressway, Suas, Double Trouble, Dark Loam, Holts.

Distance: 30km with 750 meters climbing

Time: 2 to 4 hours

Degree of Difficulty: Difficult to severe

Trail Waymarking: Red circle

### **BLACK ROUTE**

This black grade route is severe throughout. The trails vary rapidly from fast and flowing to tight and technical. Prolonged steep and narrow sections are common, with drop offs and variable surfaces including rock, roots, mud, loose stones and gravel that may become slippery when wet. This trail should not be undertaken unless you are a highly experienced and highly competent mountain bike rider.

#### Information

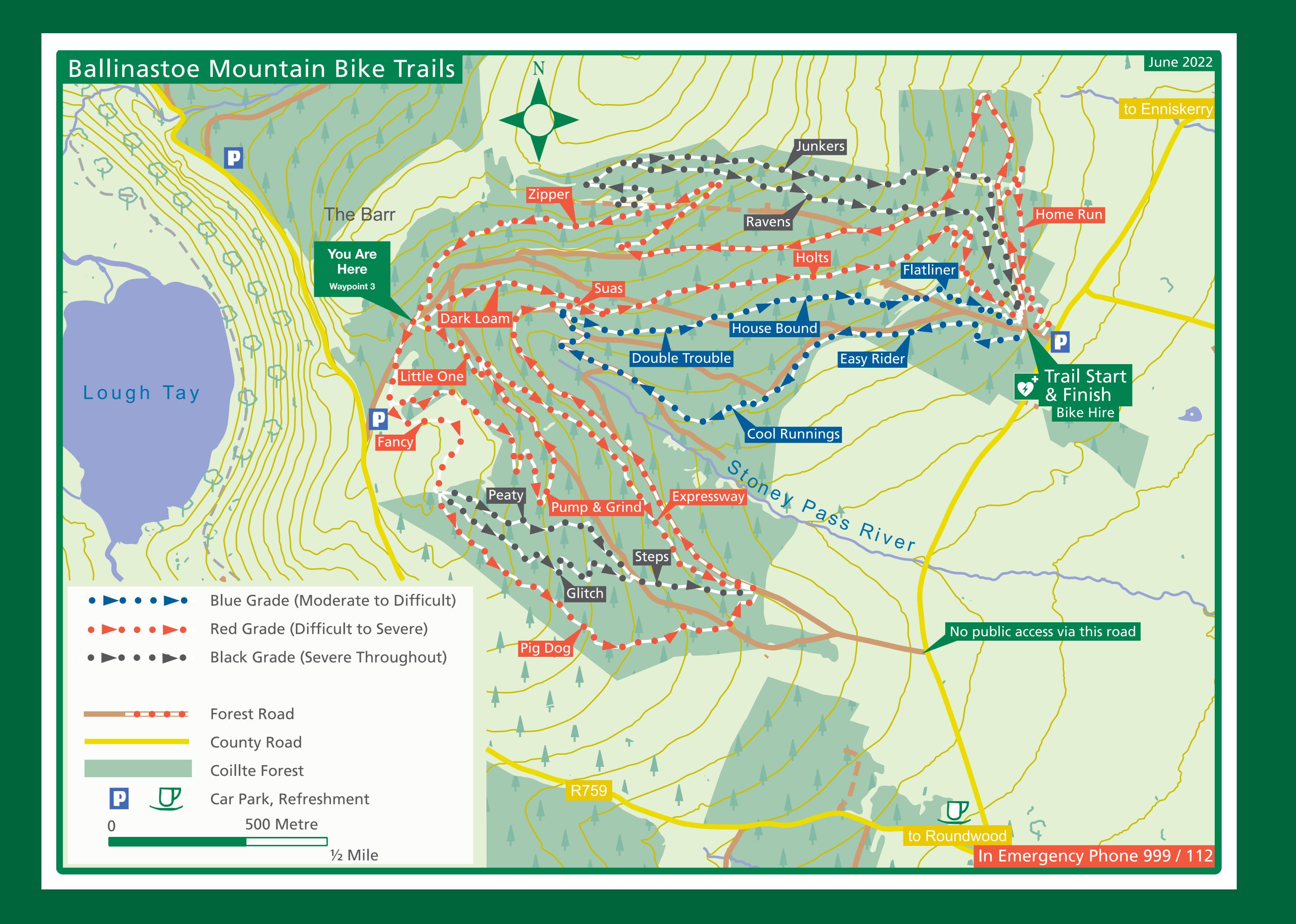
Route: Ballinastoe Black

Trails: Junkers, Ravens, Peaty, Glitch,

Distance: 16km with 500 meters climbing

Time: 2 to 3 hours

**Degree of Difficulty:** Severe throughout

















# WAYPOINT 4

# DECISION TIME: TURN RIGHT FOR THE FULL RED ROUTE AND BLACK TRAILS OR TURN LEFT FOR A SHORTER RED ROUTE

Welcome to the Ballinastoe Mountain Bike Trails. This is a network of purpose-built singletrack trails and forest roads that are designated for use by mountain bikes on a waymarked circular route. There are three routes to choose from, one of which is blue grade, the other two are more challenging red and black grade options. The trails take riders through beautiful forest and open land with fantastic views over Lough Tay and the Irish Sea.

Forest road climbs lead you into tight twisty singletrack with lots of fast descents, ups and downs, tight turns and technical rocky bits, guaranteed to leave you smiling! The trails are waymarked in one direction, please follow the arrows.

The route uses multiple sections of forest roads and crosses many walking trails. You should expect to encounter vehicles and other forest users at any time.

In general, the trail is exposed on the upper slopes and can be very windy in poor weather. Please make sure your mountain bike is in good working order and that you have an appropriate level of fitness and skill level to undertake these trails. All riders should be appropriately dressed and wear a helmet at all times. Please ride with consideration for other forest users and control your speed.

#### **BLUE ROUTE**

This blue grade trail is graded moderate, with numerous difficult sections along the route. The trails vary from fast and flowing to tight and technical. Sometimes steep and narrow, with variable surfaces including rock, roots, mud, loose stones and gravel that may become slippery when wet. This trail is for proficient cyclists only.

#### Information

Route: Ballinastoe Blue

Trails: Easy Rider, Cool Runnings, Double Trouble, House Bound, Flat Liner, Home Run

Distance: 5km with 100 meters climbing

Time: 1 to 2 hours

Degree of Difficulty: Moderate to difficult

Trail Waymarking: Blue circle

#### **RED ROUTE**

This red grade route is difficult throughout with numerous severe sections along the route. The trails vary from fast and flowing to tight and technical. Frequently steep and narrow, with variable surfaces including rock, roots, mud, loose stones and gravel that may become slippery when wet. This trail is not for novice mountain bike riders.

#### Information

Route: Ballinastoe Red

Trails: Zipper, Pump & Grind, Fancy, Pig Dog, Little One, Expressway, Suas, Double Trouble, Dark Loam, Holts.

Distance: 30km with 750 meters climbing

Time: 2 to 4 hours

Degree of Difficulty: Difficult to severe

Trail Waymarking: Red circle

### **BLACK ROUTE**

This black grade route is severe throughout. The trails vary rapidly from fast and flowing to tight and technical. Prolonged steep and narrow sections are common, with drop offs and variable surfaces including rock, roots, mud, loose stones and gravel that may become slippery when wet. This trail should not be undertaken unless you are a highly experienced and highly competent mountain bike rider.

#### Information

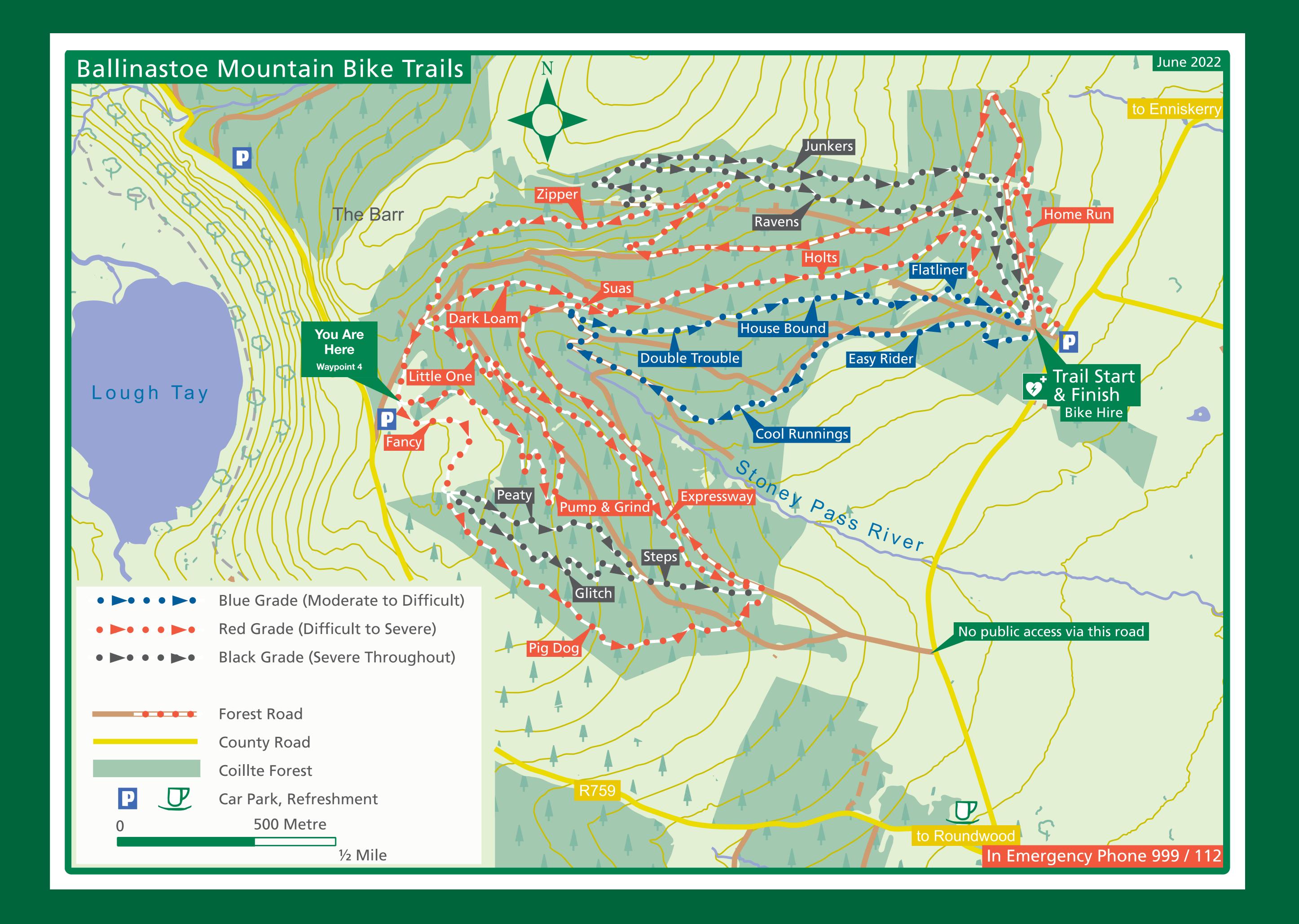
Route: Ballinastoe Black

Trails: Junkers, Ravens, Peaty, Glitch,

Distance: 16km with 500 meters climbing

Time: 2 to 3 hours

**Degree of Difficulty:** Severe throughout

















# WAYPOINT 5

## DECISION TIME: FOLLOW 'PIG DOG' TRAIL FOR THE RED ROUTE OR TURN LEFT FOR EITHER OF THE BLACK TRAILS

Welcome to the Ballinastoe Mountain Bike Trails. This is a network of purpose-built singletrack trails and forest roads that are designated for use by mountain bikes on a waymarked circular route. There are three routes to choose from, one of which is blue grade, the other two are more challenging red and black grade options. The trails take riders through beautiful forest and open land with fantastic views over Lough Tay and the Irish Sea.

Forest road climbs lead you into tight twisty singletrack with lots of fast descents, ups and downs, tight turns and technical rocky bits, guaranteed to leave you smiling! The trails are waymarked in one direction, please follow the arrows.

The route uses multiple sections of forest roads and crosses many walking trails. You should expect to encounter vehicles and other forest users at any time.

In general, the trail is exposed on the upper slopes and can be very windy in poor weather. Please make sure your mountain bike is in good working order and that you have an appropriate level of fitness and skill level to undertake these trails. All riders should be appropriately dressed and wear a helmet at all times. Please ride with consideration for other forest users and control your speed.

## **BLUE ROUTE**

This blue grade trail is graded moderate, with numerous difficult sections along the route. The trails vary from fast and flowing to tight and technical. Sometimes steep and narrow, with variable surfaces including rock, roots, mud, loose stones and gravel that may become slippery when wet. This trail is for proficient cyclists only.

#### Information

Route: Ballinastoe Blue

Trails: Easy Rider, Cool Runnings, Double Trouble, House Bound, Flat Liner, Home Run

Distance: 5km with 100 meters climbing

Time: 1 to 2 hours

Degree of Difficulty: Moderate to difficult

Trail Waymarking: Blue circle

## **RED ROUTE**

This red grade route is difficult throughout with numerous severe sections along the route. The trails vary from fast and flowing to tight and technical. Frequently steep and narrow, with variable surfaces including rock, roots, mud, loose stones and gravel that may become slippery when wet. This trail is not for novice mountain bike riders.

#### Information

Route: Ballinastoe Red

Trails: Zipper, Pump & Grind, Fancy, Pig Dog, Little One, Expressway, Suas, Double Trouble, Dark Loam, Holts.

Distance: 30km with 750 meters climbing

Time: 2 to 4 hours

Degree of Difficulty: Difficult to severe

Trail Waymarking: Red circle

### **BLACK ROUTE**

This black grade route is severe throughout. The trails vary rapidly from fast and flowing to tight and technical. Prolonged steep and narrow sections are common, with drop offs and variable surfaces including rock, roots, mud, loose stones and gravel that may become slippery when wet. This trail should not be undertaken unless you are a highly experienced and highly competent mountain bike rider.

#### Information

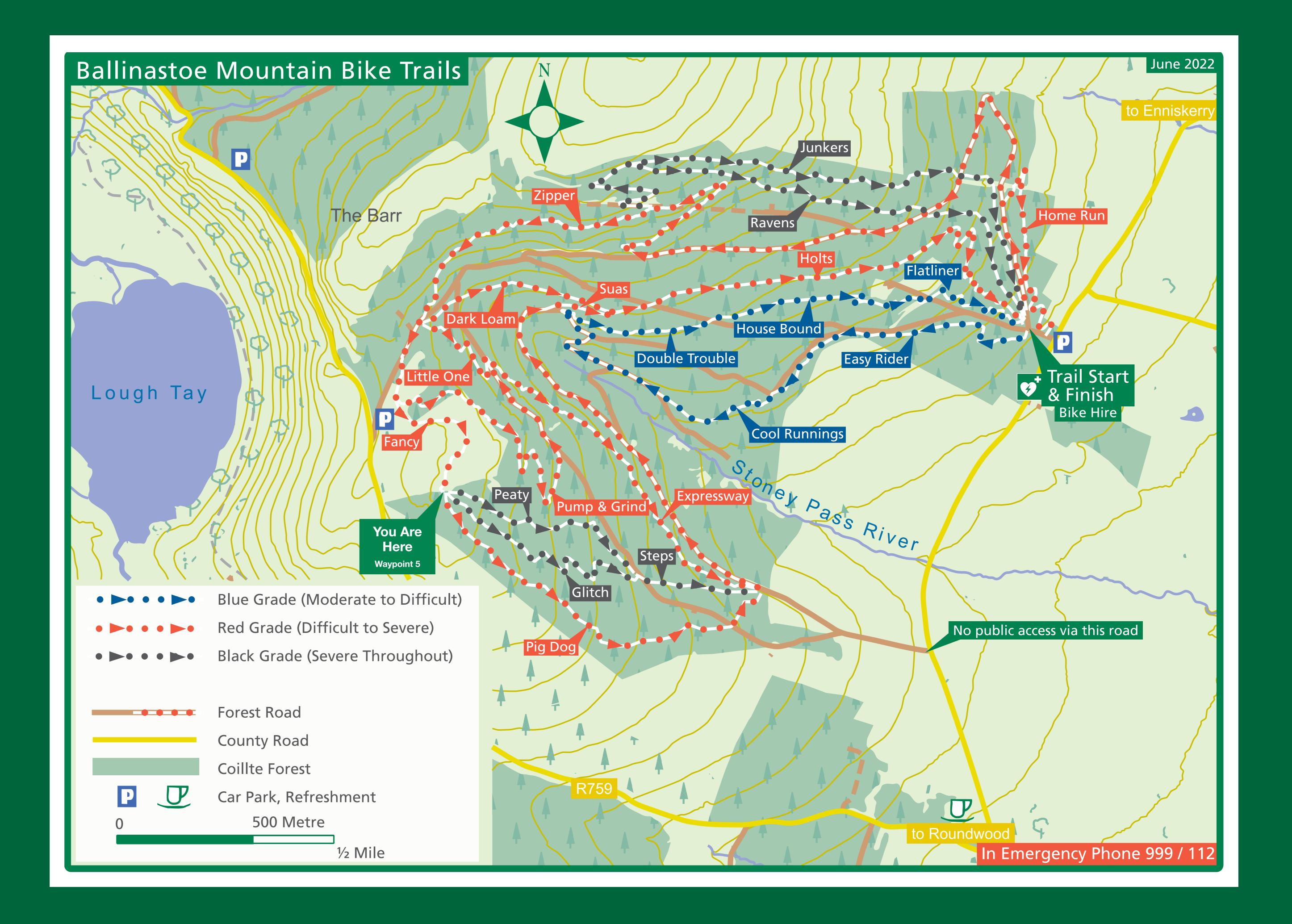
Route: Ballinastoe Black

Trails: Junkers, Ravens, Peaty, Glitch,

Distance: 16km with 500 meters climbing

Time: 2 to 3 hours

**Degree of Difficulty:** Severe throughout

















# WAYPOINT 6

# DECISION TIME: CHOOSE FROM EITHER OF THE TWO BLACK TRAILS

Welcome to the Ballinastoe Mountain Bike Trails. This is a network of purpose-built singletrack trails and forest roads that are designated for use by mountain bikes on a waymarked circular route. There are three routes to choose from, one of which is blue grade, the other two are more challenging red and black grade options. The trails take riders through beautiful forest and open land with fantastic views over Lough Tay and the Irish Sea.

Forest road climbs lead you into tight twisty singletrack with lots of fast descents, ups and downs, tight turns and technical rocky bits, guaranteed to leave you smiling! The trails are waymarked in one direction, please follow the arrows.

The route uses multiple sections of forest roads and crosses many walking trails. You should expect to encounter vehicles and other forest users at any time.

In general, the trail is exposed on the upper slopes and can be very windy in poor weather. Please make sure your mountain bike is in good working order and that you have an appropriate level of fitness and skill level to undertake these trails. All riders should be appropriately dressed and wear a helmet at all times. Please ride with consideration for other forest users and control your speed.

#### **BLUE ROUTE**

This blue grade trail is graded moderate, with numerous difficult sections along the route. The trails vary from fast and flowing to tight and technical. Sometimes steep and narrow, with variable surfaces including rock, roots, mud, loose stones and gravel that may become slippery when wet. This trail is for proficient cyclists only.

#### Information

Route: Ballinastoe Blue

Trails: Easy Rider, Cool Runnings, Double Trouble, House Bound, Flat Liner, Home Run

Distance: 5km with 100 meters climbing

Time: 1 to 2 hours

Degree of Difficulty: Moderate to difficult

Trail Waymarking: Blue circle

#### **RED ROUTE**

This red grade route is difficult throughout with numerous severe sections along the route. The trails vary from fast and flowing to tight and technical. Frequently steep and narrow, with variable surfaces including rock, roots, mud, loose stones and gravel that may become slippery when wet. This trail is not for novice mountain bike riders.

#### Information

Route: Ballinastoe Red

Trails: Zipper, Pump & Grind, Fancy, Pig Dog, Little One, Expressway, Suas, Double Trouble, Dark Loam, Holts.

Distance: 30km with 750 meters climbing

Time: 2 to 4 hours

Degree of Difficulty: Difficult to severe

Trail Waymarking: Red circle

### **BLACK ROUTE**

This black grade route is severe throughout. The trails vary rapidly from fast and flowing to tight and technical. Prolonged steep and narrow sections are common, with drop offs and variable surfaces including rock, roots, mud, loose stones and gravel that may become slippery when wet. This trail should not be undertaken unless you are a highly experienced and highly competent mountain bike rider.

#### Information

Route: Ballinastoe Black

Trails: Junkers, Ravens, Peaty, Glitch,

Distance: 16km with 500 meters climbing

Time: 2 to 3 hours

**Degree of Difficulty:** Severe throughout

